

1333 M STREET DATE: 10-30-13

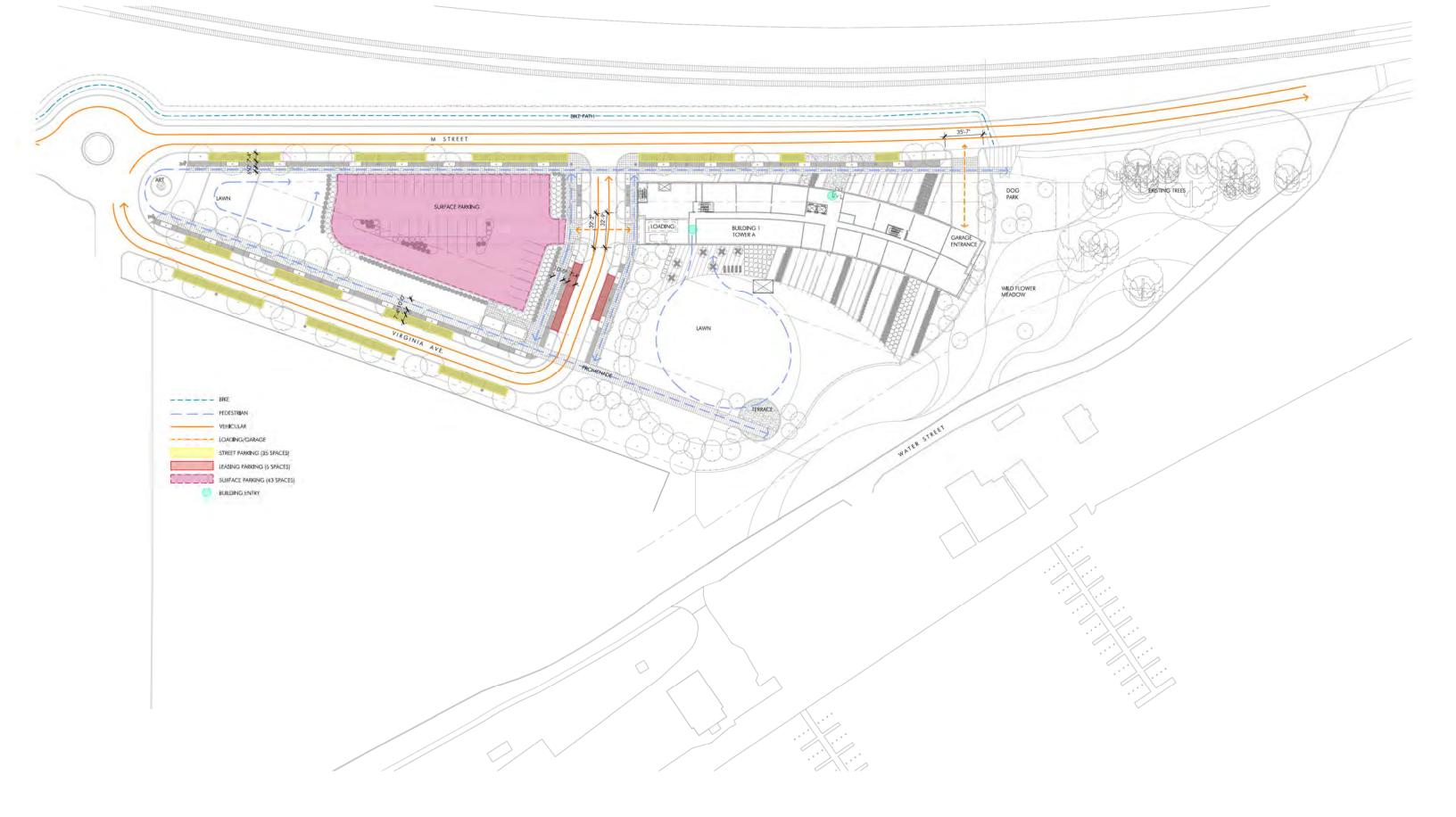
SECTOR 2 PLANTING PLAN

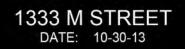
15 SCALE: 10' 20

	Serviceberry	8 10 -1	665	undhwern - 3 stores minimum (d. beindhing
	Red Maple	4 1 2 col	865	single stem, symmetric at, tot, prononing
	River Back	14-16 bi .	666	incluster, follownshing, 3 tune transm
	Konste Disposit	14-16-16	846	single stem, symmetrical, fall branching
596	Actime Good Guekge	4 5/2 rol	685	single stem, symmetrical, fall anarchicag, malk ze
	San Magnala	748 Br.	833	metister + 3 sters merimani, lef braschieg
	Willow Orde	4 1/2 col	885	single story symmetry of Tall participing
	Curouse Alkoice	42,48,51		5 : c.
	Recorder Dogwordi	42 18 m		5 4 4
	Industry Holly	42 (48 m)		5
	Ongoe grape rolly	42,48,20		5.42
``	v <sub>rw</sub>	30 (36 %)		4 (6.2
ala -	Charges Asticle	i gat	Con	12 oac.
	Red Columpine	i gai	Cont	12 o.c.
	WIG Geogra	i gui	Cost.	18 o.c.
	Biocond Aster	i gui	Cent	18 (5.)
	Tody Ferr	? gri	Cent	18
ich hiert	Bromona	' gu	Cart	18.55
	Bine Solve indigo	2 gal.	Cont	36.01
CPD(940)	Incration! Contopos	2 cpt.	Cont	24 101
	Puple Conclosed	2.665	Cont	24.64
	American Algminist	i get	Czert	12 out
	Binzing Star	i gai	Cont	24 o.c.
0. 004045	Secondary	2 ga:	Cort.	18 o.c.
Karl Lorenne	Featron Kord Crass	? gu	Cert	24.00
	Onk Serge	i ge	Cart	18.01
	River Oats	2 գո.	Cont	36.01
	Conjugas	i April	Cart	12 .0.7
n Esonitaten	Bishops Hot	1 April	Cart	12 .0.7
	full Festive Justice			Scattlest lanes (per sec get )
	Big Bios groupe	2 1.4	PP -	12 157
	Pine Malely Gross	2 gad	Cont	36
No Wroga	Longuan	i gai	Cost.	12 o.c.
late we <sup>ll th</sup> oe <sup>th</sup> est test				16#/acre secong role
	Creeping sov kage	. go	Cent	12
	Title Shoetern	2 go	Cont	24.55
	Actum Made Grass	' qu	Cont	18.00
	Indian Grass	2 q.c.	Cont	24.07

PARKERRODRIGUEZ, INC. Planning | Urban Design | Landscape Architecture











## PARKERRODRIGUEZ, INC. Planning | Urban Design | Landscape Architecture

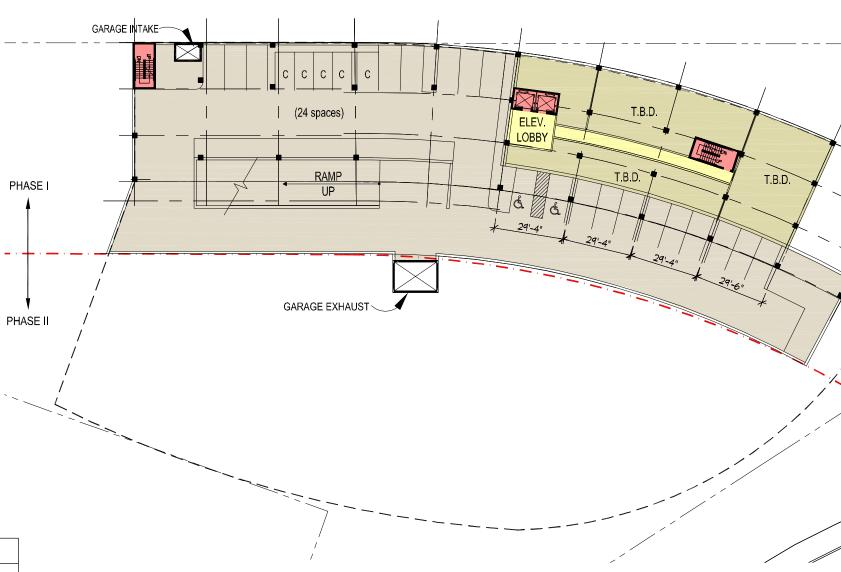


 PHASE 1 - B

PHASE I - PARKING DATA		
LEVEL	# SPACES	
P1 LEVEL	27	
P2 LEVEL	24	
SURFACE	44	
TOTAL	95	
BICYCLE PARKING DATA		
P1 LEVEL	73	
P2 LEVEL	0	
TOTAL	73	

( <b>1</b> )	PHASE I - BELOW GRADE
U	

10' 5' 0 10' 1:40 (11x17 size sheet

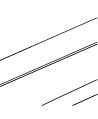


1333 M STREET DATE: 10-30-13 SE 1 - BELOW GRADE PLAN P2 LEVEL







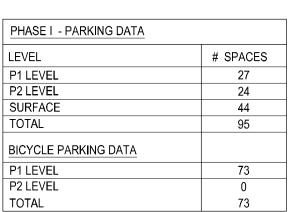


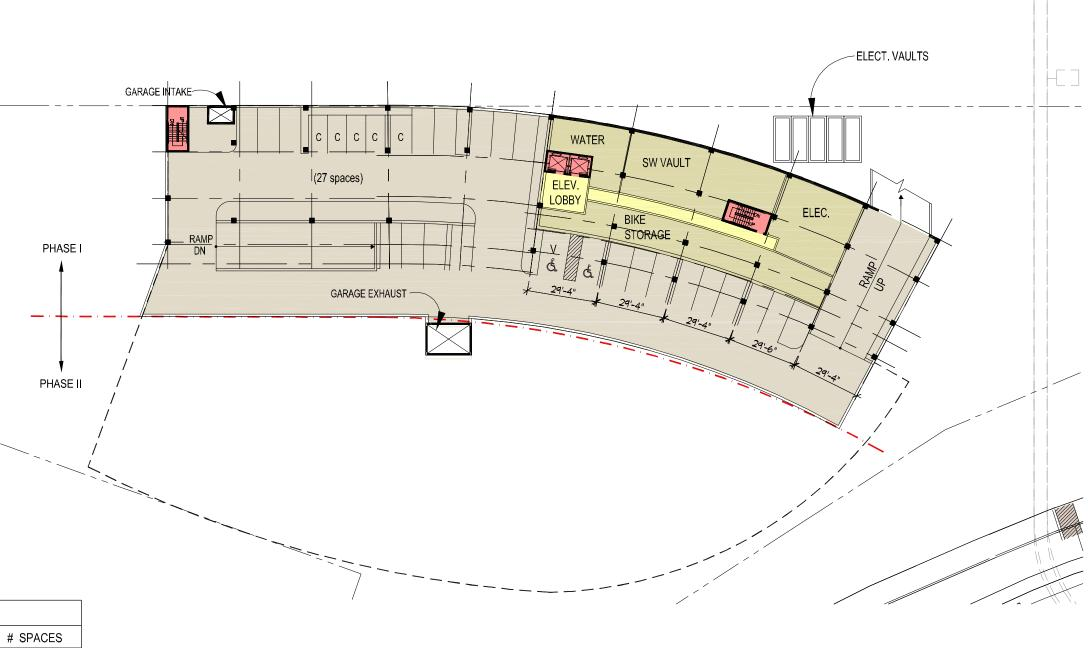
E PLAN, P2 LEVEL

PHAS	E 1 - BELOW GRADE PLAN	
	P1 LEVEL	

PHASE I - PARKING DATA		
LEVEL	# SPACES	
P1 LEVEL	27	
P2 LEVEL	24	
SURFACE	44	
TOTAL	95	
BICYCLE PARKING DATA		
P1 LEVEL	73	
P2 LEVEL	0	
TOTAL	73	

1333 M STREET DATE: 10-30-13





## P1 LEVEL FLOOR PLAN

NORTH SCALE: AS NOTED

18

(1)

10 5 0 10 1.40 (11x17 size sheet)

