The Bridge District

Parcels 3 & 4

632 Howard Rd. SE Washington DC

The Douglass LLC 1627 Eye St NW, Suite 920 Washington, DC 20006 T 202 393 8090



July 30, 2021

632 Howard Rd. SE Washington DC





Project Team:

Ownership

The Douglass LLC 1627 Eye St NW, Suite 920 Washington, DC 20006 T 202.393.8090

Zoning Attorney

Goulston & Storrs 1999 K Street NW, 5th Floor Washington, DC 20006 T 202.721.0011

Architect

ZGF Architects LLP 600 14th Street NW, Suite 800 Washington, DC 20005 T 202.380.3120

Civil

Wiles Mensch Corp - DC 510 8th Street SE Washington, DC 20003 T 202.638.4040

Landscape

Lemon Brooke, LLC 31 Oxbow Road Concord MA 01742 T 978.849.3185

Structural

SK&A 1155 Connecticut Ave NW, Suite 800 Washington, DC 20036 T 202.659.2520

Interiors

Cecconi Simone Inc 1335 Dundas Street West, Toronto, Ontario M6J 1Y3 T 416.588.5900

MEP

Integral Group, Inc 750 17th Street NW, Suite 200 Washington DC 20006 T 202.539.6130

Architectural Series

A0.01 Table of Contents A0.02 Location Map A0.03 Site Context A0.04 Site Connectivity A0.05 Neighborhood Amenities A0.06 Site Aerial View **A0.07 Project Priorities** A0.08 Future Development Aerial View A0.09 Phase 1 Development Site Plan A0.10 Future Development Site Plan A0.11 Site Circulation & Access

A1.01 Zoning Map

A1.02 Zoning Analysis Summary

A1.03 GFA & FAR A1.04 Unit Mix

A1.05 Inclusionary Zoning A1.06 Courtyard Diagram

A1.07 Porch Diagram

A1.08 Porch Diagram A1.09 LEED Scorecard

A1.10 GAR Scorecard

A2.01 Concept Diagram

A2.02 Project Site Plan

A2.03 Plan - Parking B2 A2.04 Plan - Parking B1

A2.05 Plan - Ground Level

A2.06 Plan - Mezzanine

A2.07 Plan - Second Floor

A2.08 Plan - Typical Floor A2.09 Plan - Penthouse

A2.10 Plan - Roof

A3.01 Section - Overall East / West

A3.02 Section - North / South at Grocery

A3.03 Section - North / South at Alley

A3.04 Penthouse - Sections

A4.01 Rendering - Aerial View

A4.02 Rendering - SW Corner

A4.03 Rendering - SW Corner Enlarged

A4.04 Rendering - Howard Road

A4.05 Rendering - Public Access Easement

A4.06 Rendering - SE Corner

A4.07 Rendering - NE Corner Enlarged

A4.08 Rendering - NE Corner A4.09 Rendering - Promenade A4.10 Rendering - NW Corner

A5.01 Façade Type Diagram

A5.02 Exterior Materials Palette A5.03 Tower Facade - Type 1

A5.04 Tower Façade - Type 2

A5.05 Tower Façade - Type 3

A5.06 Retail Base Facade - Type 1

A5.07 Retail Base Façade - Type 2 A5.08 Retail Base Façade - Type 3

A6.01 Elevation - South A6.02 Elevation - North

A6.03 Elevations - East & West

A6.04 Elevations - SW / SE Courtyards

A6.05 Elevation - NE Courtvard

A6.06 Elevations - NW / W Courtyards

Civil Series

C0.01 Plat Plan

C0.02 Existing Conditions Plan

C0.03 Existing Conditions Notes & Legend

C1.01 Site Plan

C1.02 Grading Plan

C1.03 Utility Plan

Landscape Series

L1.01 Landscape Plan - Level 1

L1.02 Enlarged Plan - Howard Street

L1.03 Section 1.A - Howard Road

L1.04 Section 1.B - Howard Road

L1.05 Enlarged Plan - Alley

L1.06 Section 1.C - Alley

L1.07 Enlarged Plan - Plaza

L1.08 Section 1.D - Plaza

L1.09 Section 1.E & 1.F - North Promenade

L1.10 Materials & Plant Palette - Level 1

L2.01 Landscape Plan - Level 2 Terraces

L2.02 Enlarged Plan - Northeast Terrace

L2.03 Section 2.A - Northeast Terrace

L2.04 Enlarged Plan - Northwest Terrace L2.05 Section 2.B - Northwest Terrace

L2.06 Enlarged Plan - West Terrace

L2.07 Section 2.C - West Terrace

L2.08 Enlarged Plan - South Terraces

L2.09 Precedent Images - South Terraces

L2.10 Section 2.D - Southwest Terrace

L2.11 Section 2.E - Southeast Terrace

L2.12 Materials & Plant Palette - Level 2

L3.01 Landscape Plan - Penthouse

L3.02 Enlarged Plan - Pool Terrace

L3.03 Section 3.A - Penthouse Pool

L3.04 Section 3.B - Penthouse Terrace L3.05 Materials & Plant Palette - Pool Terrace

L3.06 Materials & Plant Palette - Penthouse

L4.01 Landscape Plan - Rooftop

L4.02 Materials & Plant Palette - Rooftop

Appendix A: **Site & Project Views**

A7.01 Site Views Key Plan

A7.02 View From Pleasant Street SE

A7.03 View From Howard Road SE

A7.04 View From Barry Farm

A7.05 View From Buzzard Point

A7.06 View From Navy Yard A7.07 Views From Project Site

A7.08 Views From Project Site

A7.09 Views Unaltered by Project

A7.10 Views Unaltered by Project

Appendix B: Floodplain Exhibit

C2.01 Floodplain Exhibit - Existing

C2.02 Floodplain Exhibit - Plan C2.03 Floodplain Exhibit - Sections

Appendix C: **Vehicle Maneuvering Diagrams**

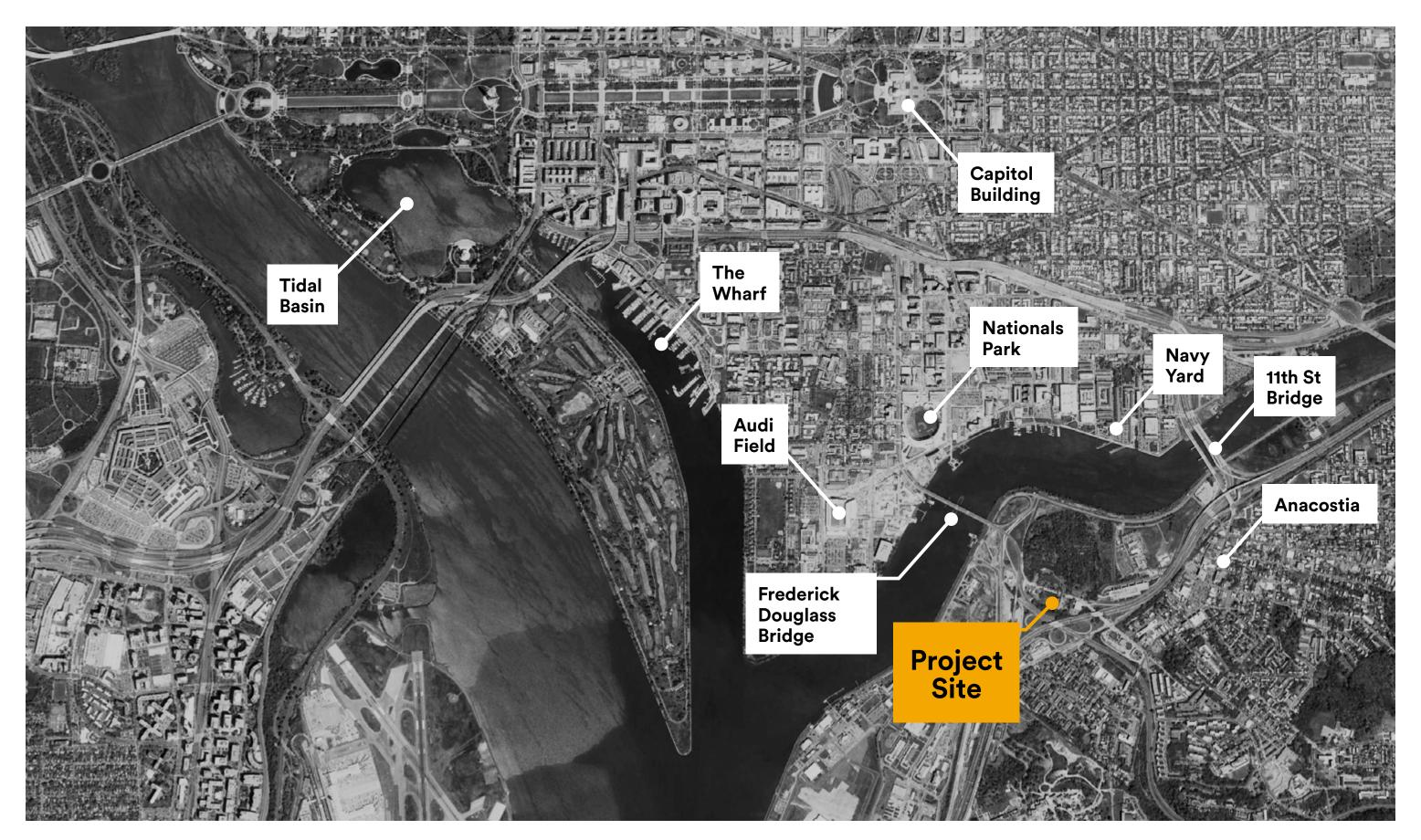
T0.01 Vehicle Profiles

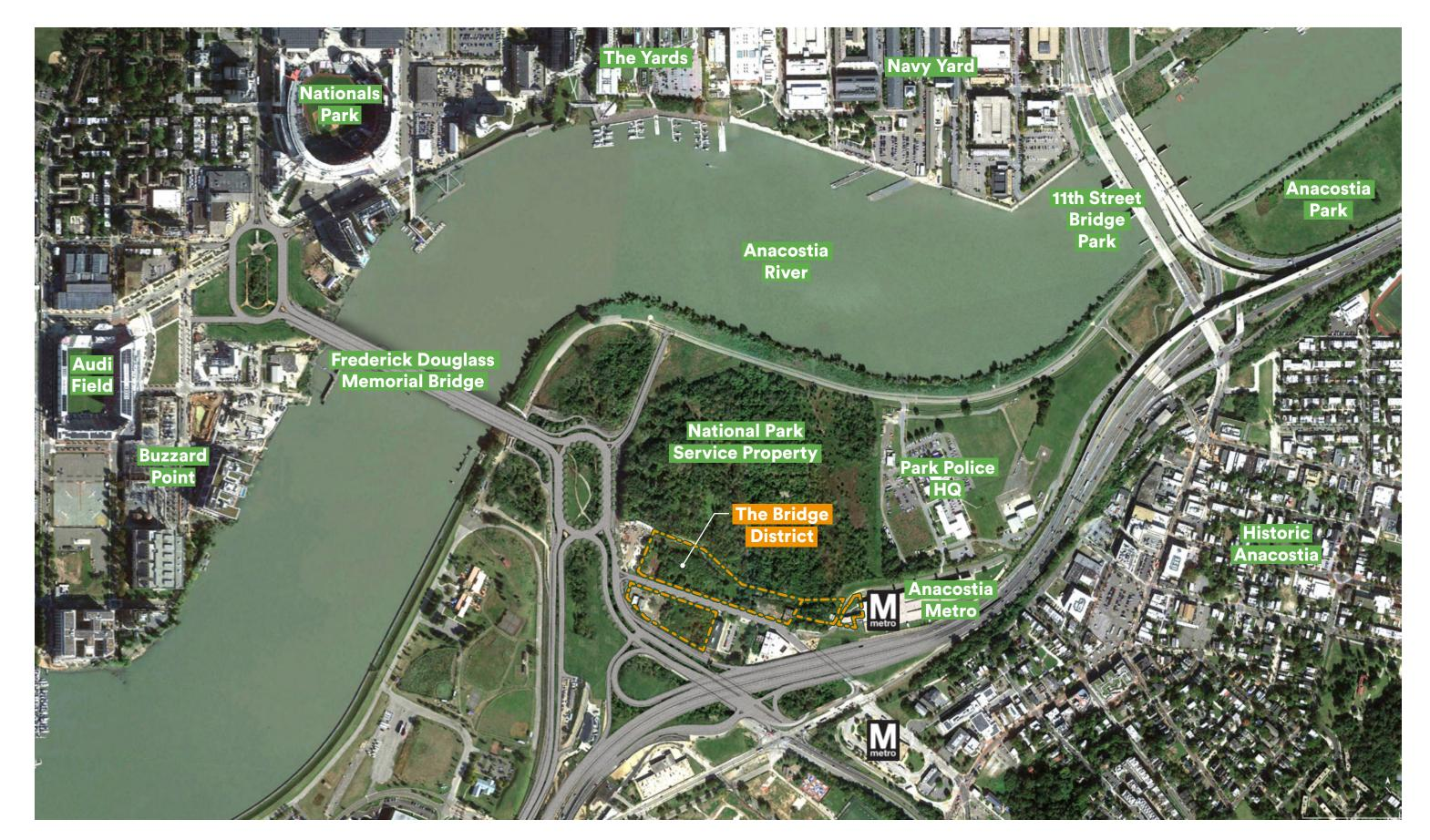
T1.01 WB-67 & WB-50 Turn Movements

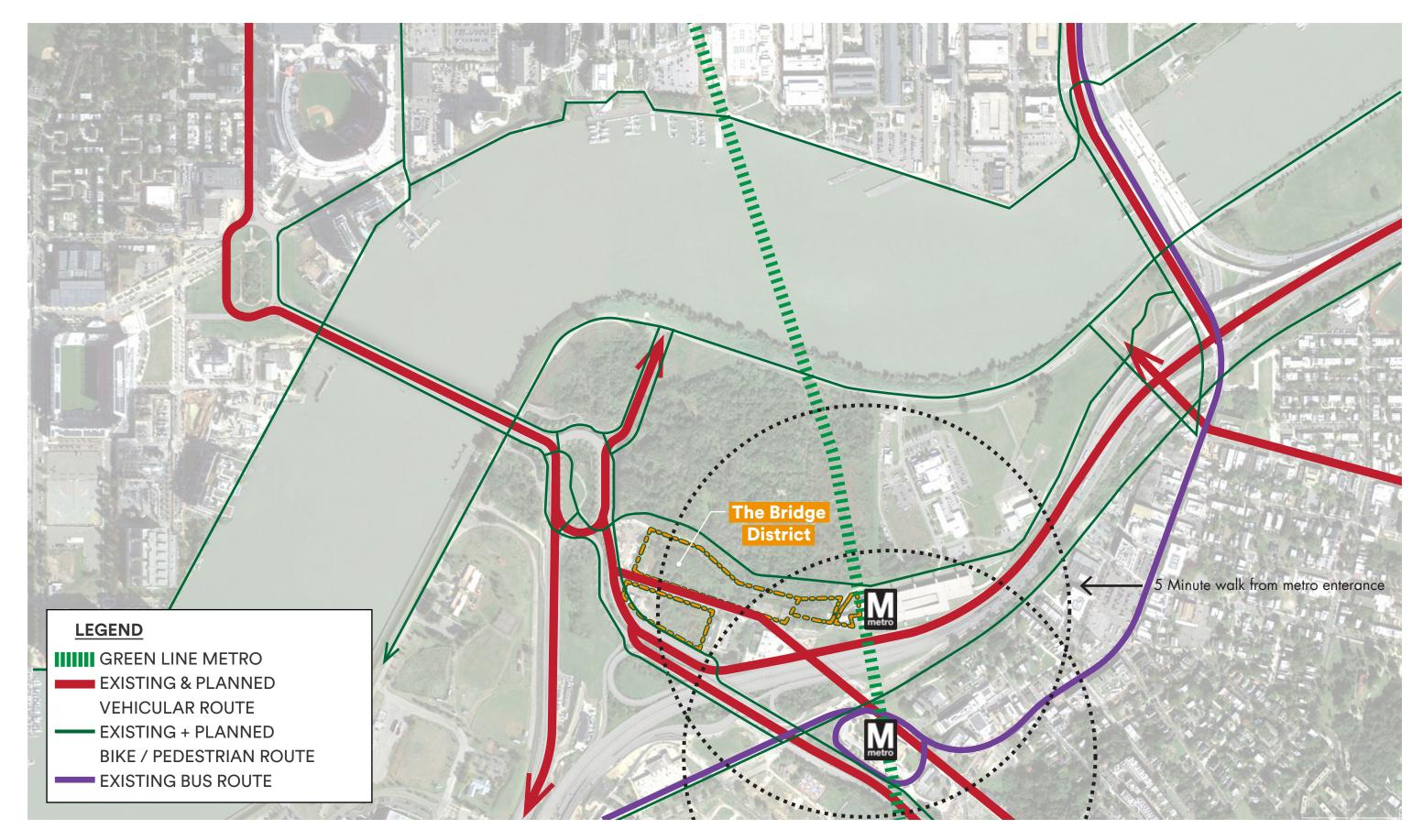
T1.02 SU-30 Turn Movements

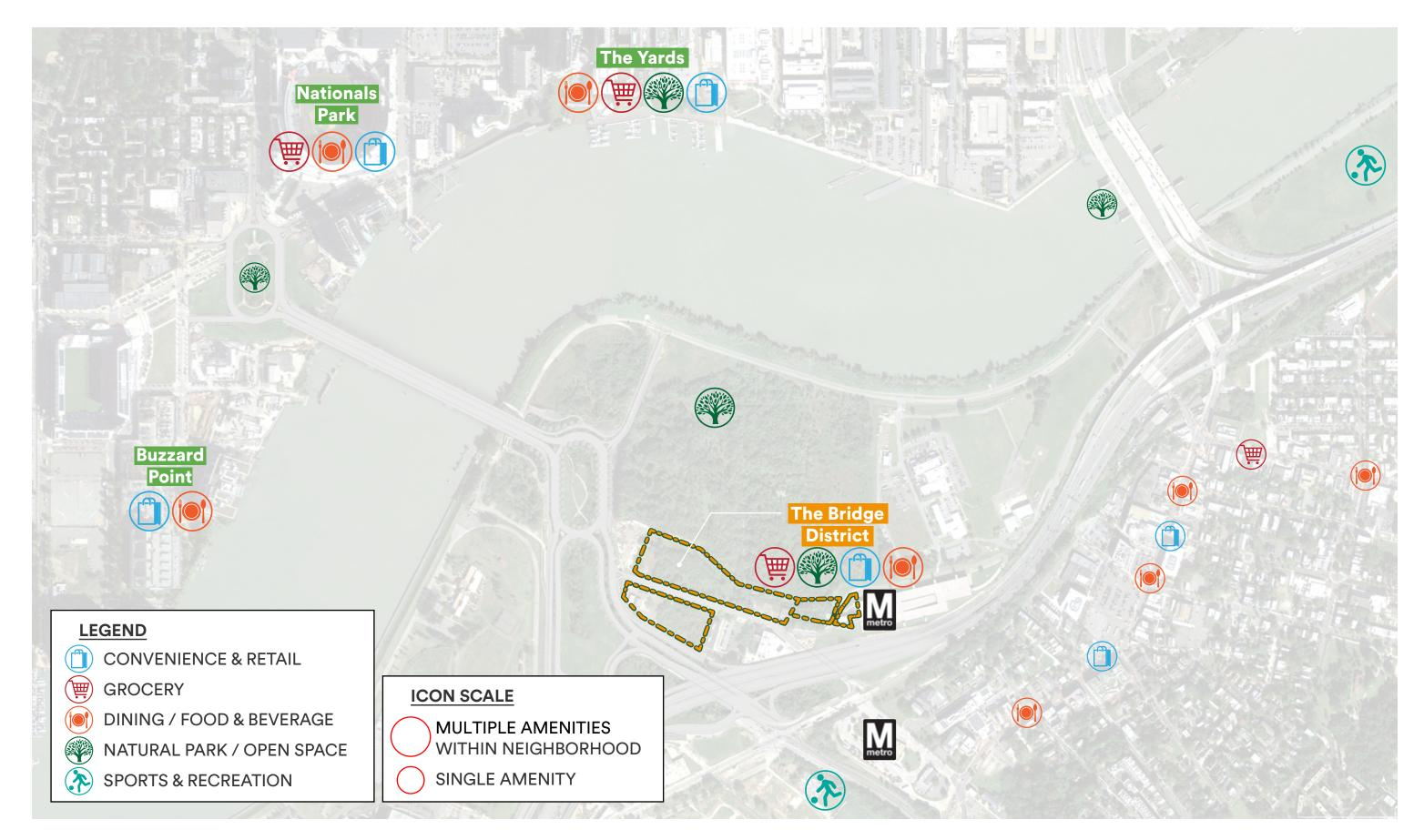
T1.03 Cargo Van Turn Movements


















Thrive in the New Normal Work from Home Balconies



Project Priorities

The Project will be the first development in the Bridge District and in the overall NHR zone. As such, it serves as the cornerstone of the future community on this largely undeveloped land. The Project provides the start needed in the Bridge District to create a thriving, highdensity neighborhood with a mix of residential, including affordable residential, retail, including community-serving and local retail, entertainment, and office uses. The Project also presents the beginning of the public space improvements and surrounding community improvements that are being made as part of the development of the Bridge District. Four "Project Priorities" form the pillars that have guided the project's design thinking.

First, the Project planning will Connect to the City & River through enhanced physical and visual links to Central DC, Historic Anacostia, and surrounding open spaces. As the first development of a planned district, the Project strives to Create Place that is active throughout the day and night, open and available to all, and defined by a character both forward-looking and rooted in local conditions. Recognizing the transformations that the Global Pandemic has taken on our home and work spaces alike, the building will provide what its residents will need to Thrive in the New Normal. Finally, the need to Connect to Nature is both an identity and moral imperative for this Project. Getting outside on balconies, terraces, and the surrounding parks are as integral to the design as its ambitious carbon-reduction and sustainable design targets.

