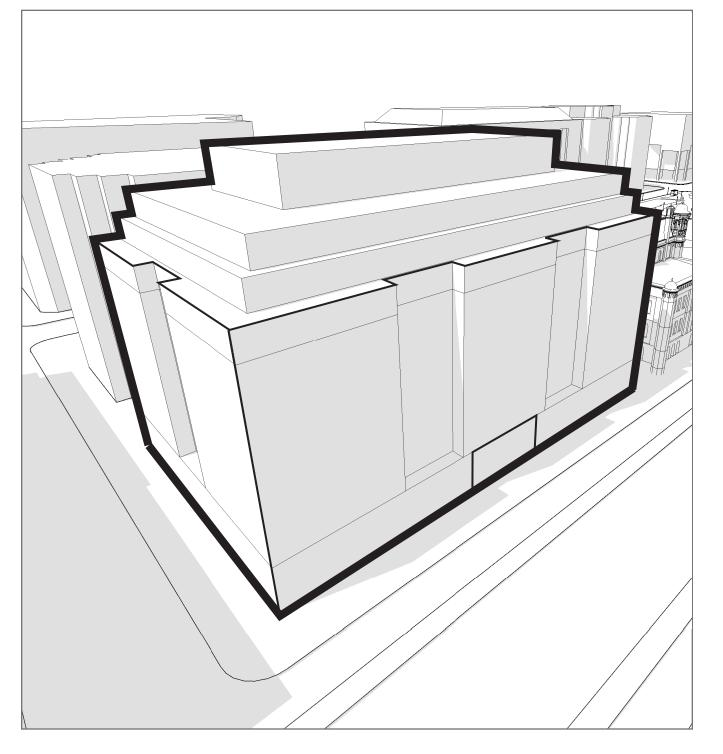

## DEVELOPMENT/ZONING DATA & DIAGRAMS MASSING COMPARISON - EXISTING & PROPOSED

#### **EXISTING**

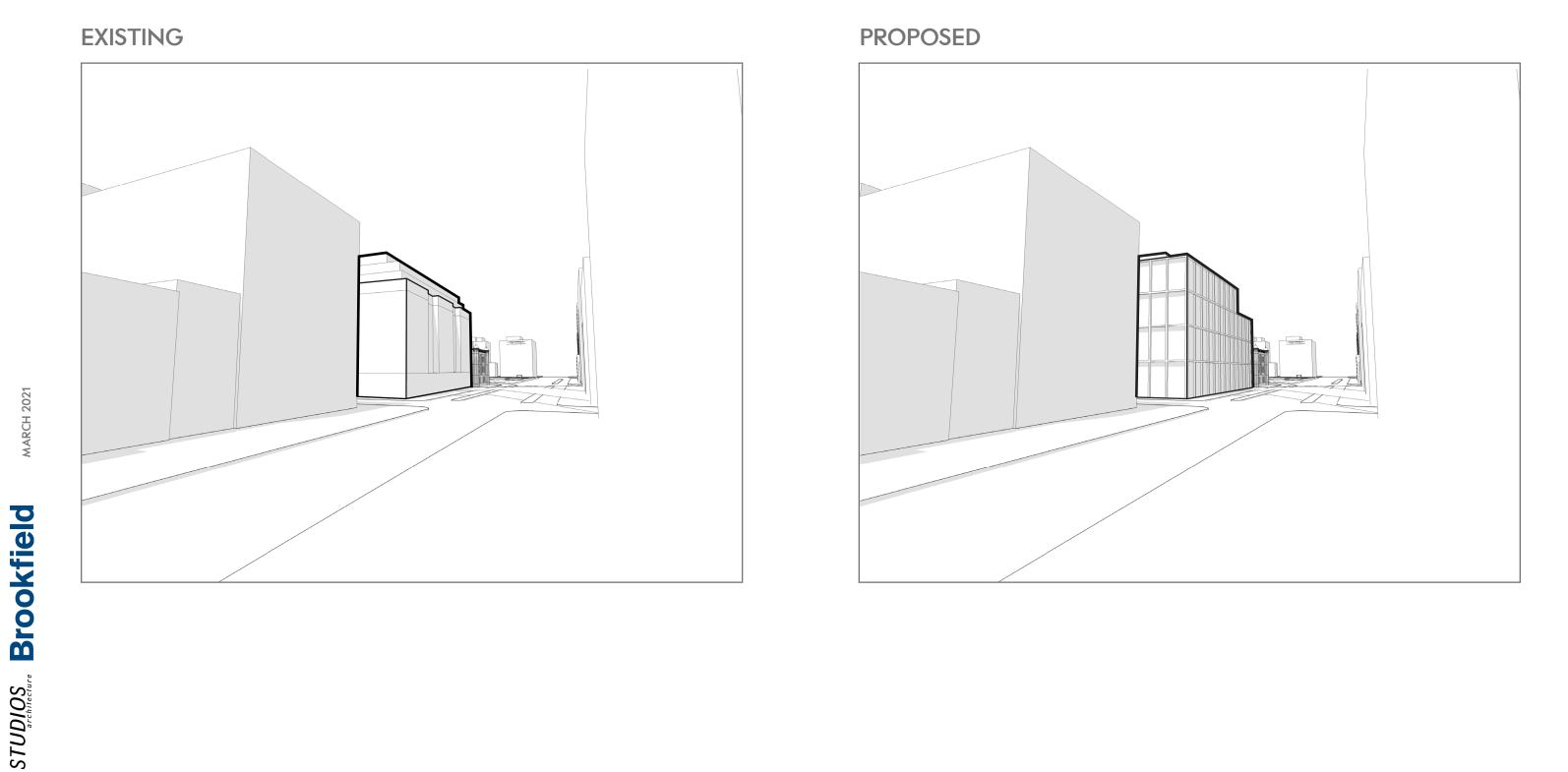


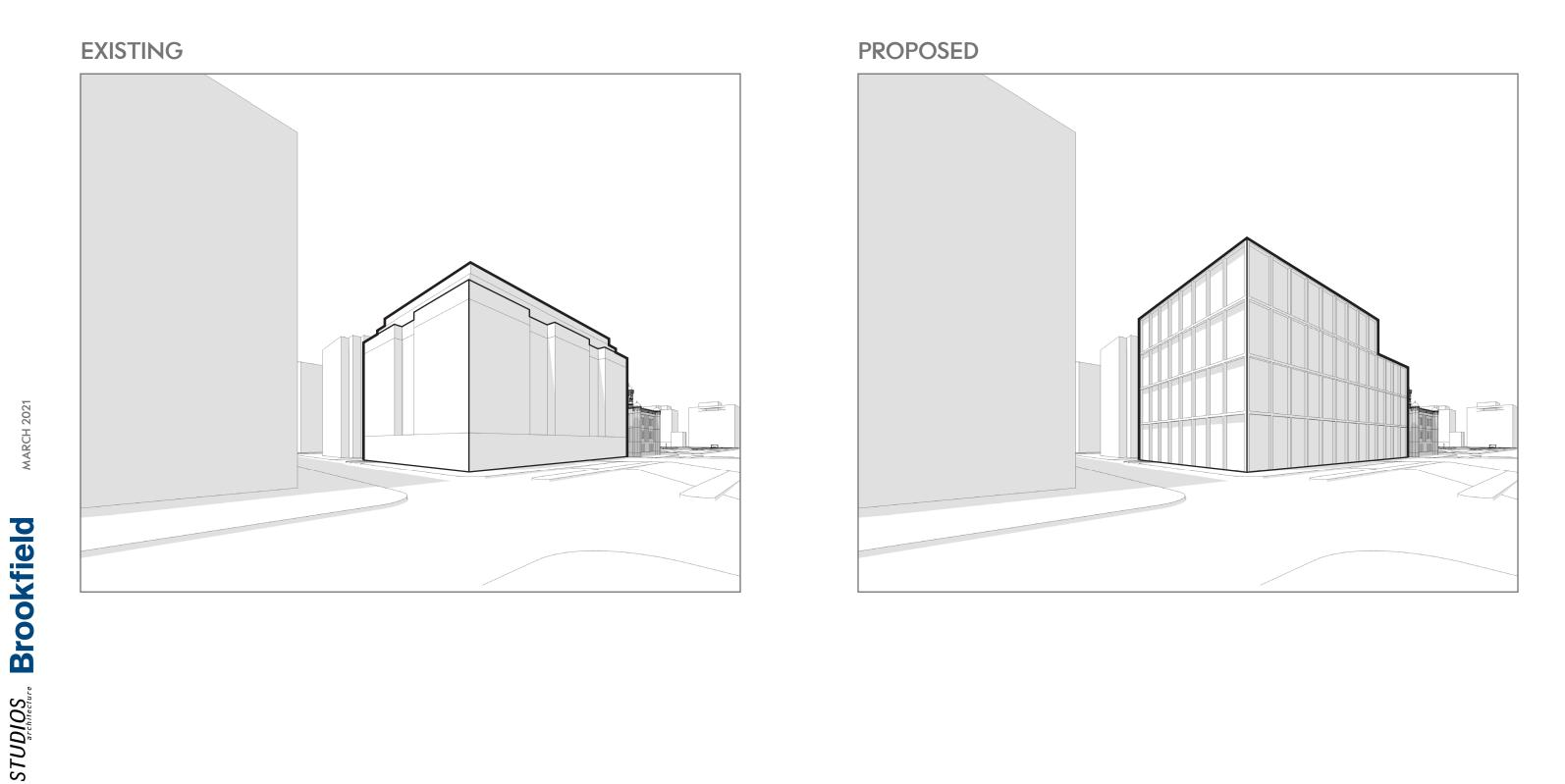
#### PROPOSED



ZONING COMMISSION District of Columbia CASE NO.89-07A EXHIBIT NO.3H4


## DEVELOPMENT/ZONING DATA & DIAGRAMS MASSING COMPARISON - 11TH & K STREETS



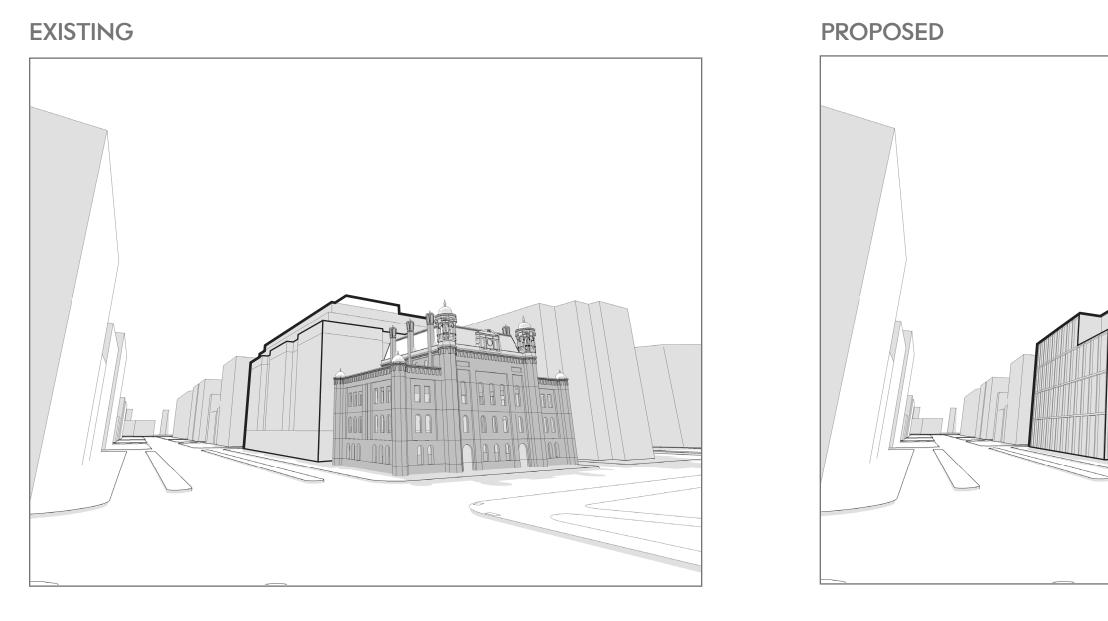


### DEVELOPMENT/ZONING DATA & DIAGRAMS MASSING COMPARISON - 12TH STREET LOOKING NORTH



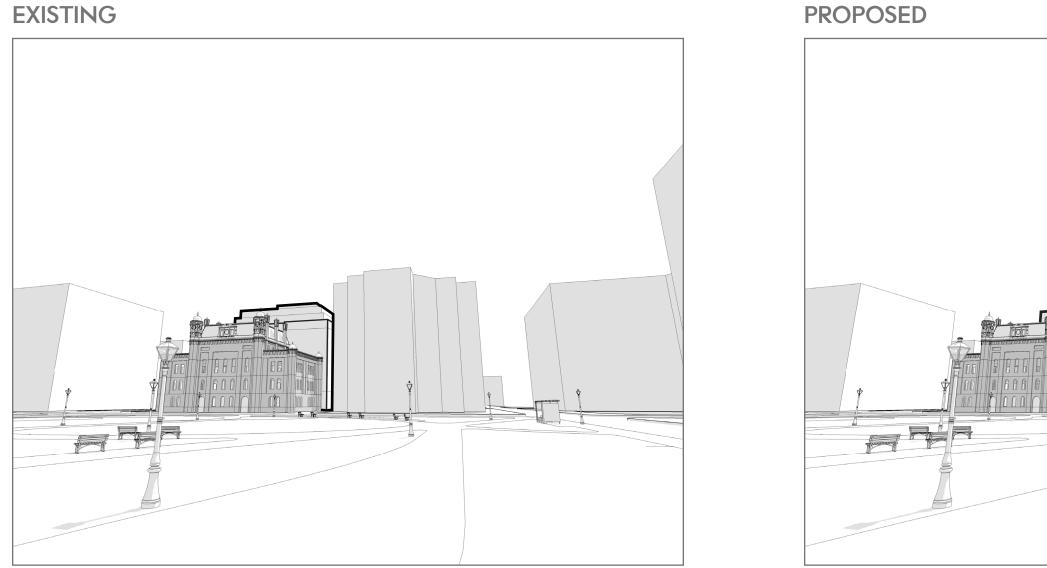


## DEVELOPMENT/ZONING DATA & DIAGRAMS MASSING COMPARISON - 13TH & K STREETS





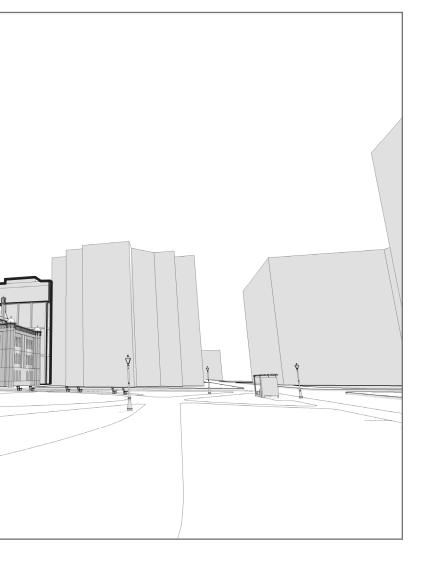
### **DEVELOPMENT/ZONING DATA & DIAGRAMS MASSING COMPARISON - FRANKLIN PARK**



\* TREES REMOVED FROM VIEW


\* TREES REMOVED FROM VIEW

MARCH 2021



#### EXISTING STRUCTURE AT PERIMETER

#### EXISTING PUNCHED WINDOWS



# **EXISTING PERIMETER RECESS**