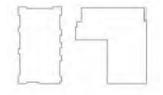


400 I STREET SW, WASHINGTON DC





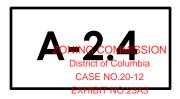









PUD & ZONING MAP AMENDMENT SUPPLEMENTAL PREHEARING SUBMISSION MARCH 23, 2021

















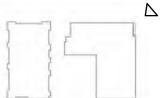
BOZZUTO WESTMINSTER CHURCH LIVING 400 I STREET SW, WASHINGTON DC

PUD & ZONING MAP AMENDMENT SUPPLEMENTAL PREHEARING SUBMISSION MARCH 23, 2021

A-2.5

SOUTH EAST AERIAL VIEW OF SITE











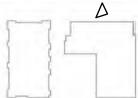


BOZZUTO WESTMINSTER CHURCH LIVING 400 I STREET SW, WASHINGTON DC

PUD & ZONING MAP AMENDMENT SUPPLEMENTAL PREHEARING SUBMISSION MARCH 23, 2021

A-2.6













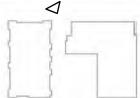
▲BOZZUTO WESTMINSTER CHURCH LIVING
400 I STREET SW, WASHINGTON DC

PUD & ZONING MAP AMENDMENT SUPPLEMENTAL PREHEARING SUBMISSION MARCH 23, 2021

A-2.7

I STREET SW STREET LEVEL














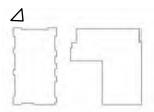
▲BOZZUTO WESTMINSTER CHURCH LIVING 400 I STREET SW, WASHINGTON DC

PUD & ZONING MAP AMENDMENT SUPPLEMENTAL PREHEARING SUBMISSION MARCH 23, 2021

A-2.8

SENIOR RESIDENTIAL ENTRANCE














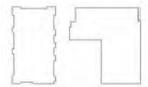
▲BOZZUTO WESTMINSTER CHURCH LIVING 400 I STREET SW, WASHINGTON DC

PUD & ZONING MAP AMENDMENT SUPPLEMENTAL PREHEARING SUBMISSION MARCH 23, 2021

A-2.9

RESIDENTIAL ENTRANCE















PUD & ZONING MAP AMENDMENT SUPPLEMENTAL PREHEARING SUBMISSION MARCH 23, 2021

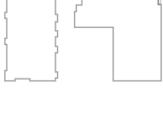
VIEW FROM MAKEMIE PLACE TOWARDS SOUTH OF SITE

A-2.10



Park and 4th Street

Entrance









400 I STREET SW, WASHINGTON DC MARCH 23, 2021 A-3.1

NORTH ELEVATION - I STREET SW