



# **Central Campus Master Plan**

December 2020

ZONING COMMISSION District of Columbia CASE NO.20-08





# **Central Campus Master Plan**

#### December 2020


#### **ADMINISTRATOR**

Derrek L. Niec-Williams
Executive Director
Campus Planning, Architecture & Development

#### **PLANNING TEAM**



Brailsford & Dunlavey
EHT TRACERIES Historic Preservation
Gorove/Slade
Lee and Associates, Inc
R. McGhee & Associates
VIKA Capitol





#### Real Estate Development & Capital Asset Management

December 2020

Warmest Greetings,

Howard University is more than a place. It is the spirit of a community. Since 1867 when we first perched on hilltop high, this special community has been engaged in a Long Walk.



This journey of ours is more than the mere crossing of souls across the north-south axis of The Yard on Commencement Day. The Long Walk is at the center of Howard University's poetic identity. This path is given life and breath in our knowing that the footsteps we take on that special axis fall alongside titans. We, like those who came before us, are now a part of The Long Walk. Every step we take across that Yard binds us together in the flow of this place we call Howard.

This Long Walk has witnessed the collective experience of generations. Women and men stolen, shackled, whisked across ocean waves, and exploited for profit. It has seen them rise from this injustice with endurance and grace. It has abetted an ongoing struggle for freedom and equality.

In my own Long Walk, I am honored to join a legacy of placemaking at my alma mater which includes the likes of Albert Irwin Cassell, Hilyard Robinson, Paul Revere Williams, Harry G. Robinson III, and countless others. In the context of this legacy, the 2020 Central Campus Master Plan was prepared with great pride and sincerity as a framework to propel us ever forward on our Long Walk.

Howard University is made manifest in its bricks and mortar, yet the place itself is only realized through the vibrancy of its living spirit. The physical campus is but a vessel for this experience.

With this in mind, I proffer three basic tenets to consider when approaching the implementation of any element of this plan: **Preservation**, **Innovation**, and **Activation**.

First, we must seek the **preservation** of that which is sacred and useful to our experience. Howard University is not a haphazard assemblage - it is a longitudinal statement. If Howard is to have a vision and plan for the future, we must understand and respect the historical organization of our sacred spaces and the defining elements of place.


Second, we must pursue **innovation** in all changes to Howard University's physical form. When approaching improvements to our environment, it is not sufficient to rest on the status quo. To embody excellence, we must constantly push the boundaries of what we think is possible.

Third, we must encourage the **activation** of our spaces to realize their fullest potential as mediums of human exchange and interaction. In doing so, we enable and emphasize the most valuable part of The Long Walk: ourselves.

For those of you who are not Bison, I humbly invite you to join us on our Long Walk, to bask in the flow of our energy, and bear witness as we take this great leap to propel Howard Forward.


Yours In Truth & Service,

Derrek L. Niec-Williams Executive Director Campus Planning, Architecture & Development



### Acknowledgments

(to be included in post-hearing submission)



# **Table of Contents**

Pre	tace		
	Figur	es & Tables	V
Sec	ction	1	
Exe	ecuti	ve Summary	
1.1		luction	2
	1.1.1	University Overview	2
	1.1.2	Campus	3
	1.1.3	Scope of the Campus Master Plan	4
1.2	Plann	ing for The Future	6
	1.2.1	Planning Principles	6
	1.2.2	Future Campus Needs	6
	1.2.3	Transportation & Parking	10
1.3	Conse	ervation	11
	1.3.1	Historic Resources	11
	1.3.2	Landscape and Open Space	11
	1.3.3	Sustainability	11
1.4	Renov	vation, Decommissioning & Demolition	11
1.5	Involv	ring the Community	11
	1.5.1	Community Engagement	11
Sec	ction	2	
Ho		University District of Columbia	
		rd in DC	16
2.1	Origin		16
2.2		We Are	17
		Academic Profile	18
	2.2.2	Student Body & Achievements	26
	2.2.3	Research Achievements	27
	2.2.4		27
	2.2.5		28
2.3		on, Vision & Strategic Plan	30
	2.3.1	The Howard Forward Strategic Plan	32
2.4	_	borhood Context	33
	2.4.1	Campus Location & Community	33
	2.4.2	Institutional & Community Collaboration	36

2.5	Comn	nunity Relations	37
	2.5.1	HU Community Association	37
	2.5.2	Consensus Based Planning	38
	2.5.3	Major Events and Impacts	39
2.6	Econo	omic Contributions	41
Sec	ction 3	3	
Exi	sting	Campus Context	
3.1	Centra	al Campus Context	44
	3.1.1	Anacostia Watershed	46
	3.1.2	The DC Comprehensive Plan	47
	3.1.3	Campus Zoning and Land Use	49
	3.1.4	Central Campus Boundary	53
3.2	Camp	us History & Historic Resources	55
	3.2.1	Campus Development History & Architectural Character	56
	3.2.2	Historic Landmark Properties	65
3.3	Existi	ng Buildings by Use	68
	3.3.1	Existing Building Conditions	69
	3.3.2	Instructional Space Utilization Analysis	69
	3.3.3	Analysis Process Diagram	71
	3.3.4	Instructional Space Inventory	73
	3.3.5	Residence Life Inventory	75
3.4	Existi	ng Landscape & Open Space	76
	3.4.1	Campus Character	76
	3.4.2	Open Space	76
	3.4.3	Legacy Environments	77
	3.4.4	Tree Canopy	77
	3.4.5	Topography & Vistas	81
	3.4.6	Permeable Surface	81
3.5	Existi	ng Circulation & Parking	85
	3.5.1	Roadways	85
	3.5.2	Pedestrian Network	85
	3.5.3	Bicycle Network	89
	3.5.4	HU Shuttles	89
	3.5.5	Public Transit	91
	3.5.6	Parking	93
3.6	Infras	tructure & Utility Systems	95

### Section 4

# Planning For The Future

4.1	Plannin	g Themes	104
	4.1.1	Planning Goals	104
	4.1.2	Planning Principles	105
	4.1.3	Major Capital Projects	106
	4.1.4	Campus Population Growth	106
	4.1.5	The Future Campus	107
	4.1.6	Interdisciplinary Aggregation	108
	4.1.7	Institutional Priorities	108
	4.1.8	Planning Process	111
4.2	Develop	oment Strategy	111
	4.2.1	Proposed Development Programs	111
	4.2 (A)	Intercollegiate Athletics Annex	113
	4.2 (B)	Center for Arts & Communications	115
	4.2 (C)	Howard University Union	117
	4.2 (D)	Health Sciences Complex	119
	4.2 (E)	STEM Center	121
	4.2 (F)	Apartment-Style Residences	123
	4.2 (G)	Medical Office Building	125
	4.2 (H)	Howard University Hospital	125
	4.2 (J)	Fusion Building	129
4.3	Historic	c Preservation Study	131
	4.3.1	Purpose, Background & Scope	131
	4.3.2	Methodology	131
	4.3.3	Summary of Findings	132
	4.3.4	Recommendations	134
4.4	Campus	s Grounds	135
	4.4.1	Proposed Landscape & Open Space	135
	4.4.2	Gateways, Connections & Nodes	140
	4.4.3	Permeable Surface	141
	4.4.4	Sustainability Considerations	141
	4.4.5	Proposed Infrastructure Utilities	146
	4.4.6	Green Area Ratio	149

4.5	Transp	ortation & Parking Strategy	152
	4.5.1	Transportation Planning Principles	152
	4.5.2	Parking Supply	153
	4.5.3	Loading & Access	153
	4.5.4	Streetscape Treatment	153
	4.5.5	Signage & Wayfinding	163
	4.5.6	Comprehensive Transportation Review	167
	4.5.7	Transportation Demand Management	167
4.6	Implem	nentation Considerations	167
	4.6.1	Overview of Action-Based Sequencing	167
	4.6.2	Modernizing the Power Plant	167
	4.6.3	Advancing Healthcare, Health Sciences and STEM	168
	4.6.4	Apartment-Style Residences	171
	4.6.5	Howard University Union	172
	4.6.6	Intercollegiate Athletics Annex	173
	4.6.7	Fusion Building	174

### Section 5

## **Appendices**

- 5.1 Howard University in the District of Columbia Report
- 5.2 Historic Resource Inventory
- 5.3 Approved 2020 COVID-19 Reopening Plan & Letter of Acceptance

# **Figures**

### Section 1- Figures

			· 3.28	Existing Parking by Core vs. Peripheral Access
٠	1.1	Proposed Campus Plan	• 3.29	Existing Parking
٠	1.2	Proposed Underground Parking Renovation,	• 3.30	Existing Water Distribution
•	1.3	Renovation, Decommissioning & Demolition	• 3.31	Existing Electrical Distribution
	6 11	0. 5:	• 3.32	Steam Distribution
	Section	2 - Figures	• 3.33	Combined Sewer Distribution
	2.1	Neighborhoods	• 3.34	Gas Distribution
			· 3.35	Fiber Optic Distribution

### Section 3 - Figures

	3.1	Howard University DC Campuses			
	3.2	Anacostia Watershed		Section	4 - Figures
	3.3	DC Comprehensive Plan Future Land Use Map		4.1	Panayatian Decommissioning & Demolition
	3.4	OP Proposed Future Land Use Map Amendment	•	4.1	Renovation, Decommissioning & Demolition  Proposed Campus Plan
	3.5	OP Proposed Generalized Policy Map	•	4.2	
		Amendment	•	4.3	Athletics Annex: Massing Study
•	3.6	Existing DC Land Use Map	•	4.4	Athletics Annex: Diagrammatic Section
٠	3.7	Existing Zoning Map	•	4.5	Athletics Annex in Context
•	3.8	Current HU Central Campus Boundary	•	4.6	Athletics Annex: Plan View
•	3.9	HU Campus Boundary with Squares/Lots	•	4.7	Center for Arts & Communications: Massing Study
	3.10	Campus Development Periods		4.0	
	3.11	Existing Campus	•	4.8	Center for Arts & Communications: Diagrammatic Section
	3.12	Historic Resources	•	4.9	Center for Arts & Communications in Context
	3.13	Central Campus Buildings by Use		4.10	
	3.14	Building Conditions	•		Center for Arts & Communications: Plan View
	3.15	Landscape & Tree Canopy	•	4.11	Howard University Union: Massing Study
	3.16	Tree Canopy		4.12	Howard University Union: Diagrammatic
	3.17	Permeable Surface		7.12	Section
	3.18	Topographical Map	•	4.13	Howard University Union in Context
	3.19	Pedestrian Areas of Focus	٠	4.14	Howard University Union: Plan View
	3.20	Roadways	•	4.15	Health Sciences Complex: Massing Study
	3.21	North/South Roads	•	4.16	Health Sciences Complex: Diagrammatic Section
	3.22	East/West Roads	•	4.17	Health Sciences Complex: Context
	3.23	Bicycle Routes	•	4.18	Health Sciences Complex: Plan View
	3.24	HU Shuttle Routes	•	4.19	STEM Center: Massing Study
	3.25	Main Nodes and Roads	•	4.20	STEM Center: Diagrammatic Section
	3.26	Public Transit Routes	•	4.21	STEM Center in Context
	3.27	Existing Vehicle Access	•	4.22	STEM Center: Plan View
	المستحديدا	I I Injugraity	•	4.23	Apartment-Style Residences: Massing Study

	4.24	Apartment Style Residences * Áí Á Á Á Ñ Section	•	4.58	Existing Vehicle and Loading Access
	4.25	Apartment-Style Residences in Context	•	4.59	Proposed Vehicle and Loading Access
	4.26	Apartment-Style Residences: Plan View		4.60	Existing Howard Place Section
	4.27	Howard University Hospital & Medical Office	•	4.61	Proposed Howard Place Section
	7.27	Building in Context		4.62`	Tree Pit Bioretention
	4.28	Howard University Hospital & Medical Office Building: Massing Study		4.63	ContinuousTree Pit
	4.29	Howard University Hospital & Medical Office		4.64	Existing Bryant Street Section
	4.23	Building: Plan View		4.65	Bryant Street Proposed Section
•	4.30	Howard University Hospital & Medical Office Building: Diagrammatic Section	•	4.66	Continuous Tree Pit - Lid Planter
	4.31	Perspective In-between MOB & HUH	•	4.67	Planting Bio Swale at Hospital Drive
	4.32	Fusion Building: Massing Study	•	4.68	Georgia Ave. at School of Architecture
	4.33	Fusion Building: Diagrammatic Section	•	4.69	Georgia Ave. at College of Engineering
	4.34	Fusion Building in Context	•	4.70	Georgia Ave. at Wonder Plaza
	4.35	Fusion Building: Plan View	•	4.71	Georgia Ave. at Miner Building
	4.36	Potential HD Boundary and RLS		4.72	Campus and Building ID Signs
	4.37	The Yard (Upper Quadrangle) Proposed Perspective		4.73	Vehicular, Parking and Shuttles Signs
	4.37	Existing and Proposed Trees		4.74	Orientation & Pedestrian Signs
		The Yard - Proposed Plan	•	4.75	Elevations of Proposed Signs
	4.39	OpenSpace	•	4.76-4.93	Action-Based Sequencing Diagrams
•	4.40	Hospital Plaza Landscape Plan			
•	4.41	Hospital Plaza Landscape Perspective			
•	4.42	Gateway Connection to the Apartments			
•	4.43	McMillan Reservoir Edge - Aerial Perspective			
•	4.44				
•	4.45	Campus Edge Corridor Treatments			
•	4.46	Campus & Neighborhood Spine Treatments			
•	4.47	Proposed Pervious vs. Impervious Surface			
•	4.48	Stormwater Management			
•	4.49	Intensive vs. Extensive Green Roofs			
•	4.50	Bioretention Diagram			
•	4.51	Cistern Diagram			
•	4.52	Permeable Pavers			
•	4.53	Tree Planting			
•	4.54	Proposed Parking by Core vs. Peripheral Access			
•					
	4.55	Existing Parking by Core vs. Peripheral Access			
	4.55 4.56	Existing Parking by Core vs. Peripheral Access Removed & Remaining Parking Lots Proposed Underground Parking			

# **Tables**

Section 1 - Tables

1.1	Existing FAR Data		4.1	Projected Student Population Growth
1.2	Proposed FAR Data	•	4.2	Proposed Campus Square/Lot/FAR Data
1.3	Renovation Matrix		4.3	Renovation Matrix
			4.4	Athletics Annex Site Zoning Requirements
Section	2 - Tables		4.5	Athletics Annex Building Data
2.1	Central Campus Enrollment		4.6	CAC Site Zoning Requirements
			4.7	CAC Building Data
	o		4.8	Howard University Union Zoning Requirements
Section	3 - Tables		4.9	Howard University Union Data
3.1	RA-2 Zones		4.10	Health Sciences Complex Zoning Requirements
3.2	RA-5 Zones		4.11	Health Sciences Complex Data
3.3	MU-2 Zones		4.12	STEM Center Site Zoning Requirements
3.4	MU-4 Zones		4.13	STEM Center Data
3.5	PDR-2 Zones		4.14	Apartments Site Zoning Requirements
3.6	PDR-3 Zones		4.15	Apartments Building Data
3.7	Existing Central Campus Square / Lot / FAR Data		4.16	HUH & MOB Site Zoning Requirements
3.8	Existing Building Names		4.17	HUH & MOB Data
3.9	Facilities Condition Index Values		4.18	Fusion Building Site Zoning
3.10	Analysis Process Diagram		4.19	Fusion Building Data
3.11	Instructional Space Count		4.20	Sustainability Wheel
3.12	Projected Instructional Space Count by Type		4.21	Sustainability Benchmark
3.13	Residence Hall Bed Count			
3.14	-			
3.15	Campus Tree Chart			
3.16	Public Transit Routes			
3.17	Parking Space Count by Lot			

Section 4 - Tables

(Intentionally Blank)