



West Elevation - Perspective View

©2018 Torti Gallas Urban | 1326 H Street, NE Second Floor | Washington, DC 20002 | 202.232.3132

Enlarged West Elevation

TORTI GALLAS URBAN

November 19th, 2018



3

3




West Elevation - Perspective View

Enlarged West Elevation

November 19th, 2018 ©2018 Torti Gallas Urban | 1326 H Street, NE Second Floor | Washington, DC 20002 | 202.232.3132







Enlarged West Elevation 3836 - 3848 SOUTH CAPITOL STREET, SE A14





East Elevation - Perspective View


©2018 Torti Gallas Urban | 1326 H Street, NE Second Floor | Washington, DC 20002 | 202.232.3132

Enlarged East Elevation

TORTI GALLAS URBAN


November 19th, 2018







Enlarged East Elevation 3836 - 3848 SOUTH CAPITOL STREET, SE A15









1. Brick Masonry

4. Fiber Cement Siding Color #1

5. Fiber Cement Siding Color #2

November 19th, 2018



©2018 Torti Gallas Urban | 1326 H Street, NE Second Floor | Washington, DC 20002 | 202.232.3132

2. Windows and Doors



6. Railings, Balconies and Canopy



3. Cast Stone



TYPE A - BUILDING ENTRANCE SIGNAGE

BUILDING ENTRANCE SIGNAGE ZONE -2'-0" HEIGHT X 10'-0" LENGTH MAXIMUM 3 BD

KEY PLAN



TYPE B - GARAGE ENTRANCE SIGNAGE



TYPE C - ENTRANCE WALL SIGNAGE

GARAGE SIGNAGE ZONE -1'-6" HEIGHT X 18'-0" LENGTH MAXIMUM ALUMNIMUM

ALUMNIMUM.

ENTRANCE WALL SIGNAGE ZONE -4'-0" HEIGHT X 10'-0" LENGTH MAXIMUM ALUMNIMUM

August 10, 2018



©2018 Torti Gallas Urban | 1326 H Street, NE Second Floor | Washington, DC 20002 | 202.232.3132



November 19th, 2018



©2018 Torti Gallas Urban | 1326 H Street, NE Second Floor | Washington, DC 20002 | 202.232.3132

Civil Drawings

3836 - 3848 SOUTH CAPITOL STREET, SE

THIS PAGE INTENTIONALLY LEFT BLANK

LEGEND				
₽	BRICK			
A	CONCRETE			
ŧ	FIBERGLASS			
,¢ł	GROUND			
¢	GRANITE			
ø	GRAVEL			
P	GRASS			
₽	PAVERS			
469	VEGETATION			
°	SHRUB			
	Deciduous tree Bike racks			
OTC	TRASH CAN			
8	DOWNSPOUT			
0	CLOSED DOWNSPOUT			
0	STEEL POST			
6	VENT			
E	ELECTRIC BOX			
0	ROUND DRAIN			
÷	FIRE HYDRANT			
0	WALL LIGHT			
Ø	DRAINAGE MANHOLE			
0	SEWER MANHOLE			
ø	WATER MANHOLE			
∎ GM	gas meter			
<u>\</u>	COBRA LIGHT POLE			
ØE	ELECTRIC POLE			
Θ ⊅ ₩₩	WATER SPIGOT			
~	WATER VALVE GUY WRE			
	CLEANOUT			
Δ	DOOR			
_	OVERHEAD			
	- C - UNDERGROUND			
	— E — _ UNDERGROUND ELECTRIC			
	— G — — UNDERGROUND GAS			
	W UNDERGROUND WATER UNDERGROUND			
KAKAKAKA	STORM/SEWER			
_	FENCE LINE			
_	PROPERTY LIN			
10 10	PROPERTY UN			
	TTOM OF CURB			
FL FL0				
TW TOP OF WALL				
	ttom of Wall			
s/w sidewalk				
N/F M	ow and/or formerly			
ff finished floor				
HC HANDICAP				
Calg Cure and Gutter				
CONC. CONCRETE				
THP. THPICAL				
SAN. SANITARY SEMER				
	stul. Storiu senier Clf Chain Link Fence			
WF WROUGHT IRON FENCE				
nec RECORD				
	EASUREMENT			

UNDERGROUND UTILITY RECORDS SHOWN:

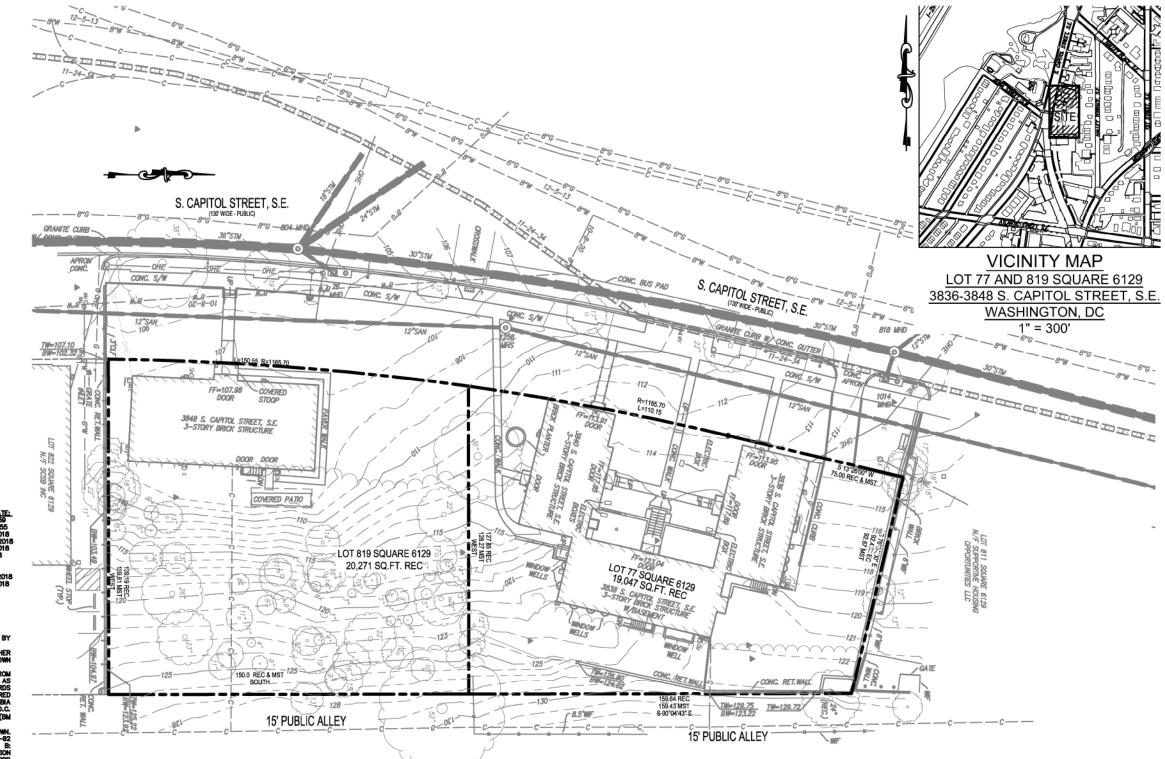
UTILITY	SOURCE	DAT
SEWER: WASA PANEL:	OS AB 19-20 SE	9-29-59
WATER: WASA PANEL:	OW AB 19-20 SE	11-21-55
ELECTRIC: PEPCO	NOT LABELED	5-9-201
GAS: WASHINGTON GAS	NONE RECEIVED AS OF	6-04-20
OCTO DONET FIBER:	REPORTED NONE	5-9-201
COMMUNICATION: VERIZON	MAP #16, GRID D-13	3-8-68
	CONDUIT S.E. 63	
	SW32(10F4), SE101(20F2)	
COMMUNICATION: MCI	REPORTED NONE	5-10-20
COMMUNICATION: COMCAST	NOT LABELED	5-9-201

GENERAL NOTES

THE INFORMATION SHOWN RESULTS FROM A FIELD SURVEY BY THIS FIRM, LAST DATE OF FIELD SURVEY MAY 29, 2018. NO TITLE REPORT FURNISHED, EASEMENTS AND/OR OTHER ENCUMBRANCES OF RECORD MAY EXIST AND ARE NOT SHOWN HEREON.

HOUMEL ANCES OF RECORD MAY EXIST AND ARE NOT SHOWN HEREON.
 BOUNDARY INFORMATION SHOWN HEREON WAS OBTAINED FROM OFFICIAL CITY RECORDS, AND VERIFED IN THE FIELD INSOFAR AS POSSIBLE PROPERTY INE DIMENSIONS FROM OFFICIAL RECORDS MAY NOT NECESSARILY AGREE WITH ACTUAL MEASURED DIMENSIONS. ALL PROPERTY LINES IN THE DISTINCT OF COLUMBIA ARE SUBJECT TO CHANGE BY THE OFFICE OF THE SURVEYOR, D.C. LEVATIONS SHOWN ARE REFERENCED TO DCOD'W DATUM (BM 10-28 & 18-31), MERDIAN REFERENCED TO DCOD'W DATUM (BM 10-28 & 18-31), MERDIAN REFERENCED TO DCOD'W DATUM (BM 10-28 & 18-31), MERDIAN REFERENCED TO DCOD'W DATUM (BM 10-28 & 18-31), MERDIAN REFERENCED TO DCOD'W DATUM (BM 10-28 & 18-31), MERDIAN REFERENCED TO DCOD'W DATUM (BM 10-28 & 18-31), MERDIAN REFERENCED TO DCOSO NORTH.
 SUBSURFACE UTILITIES, WHERE SHOWN, FOLLOW ASCE 38-82 QUALITY LEVELS A-D. & VISUALLY VERTHED VIT TEST HOLES, BE DESIGNATED WITH SURVEYED, C. RECORD INFORMATION CORRELATED WITH SURVEYED SURFACE FEATURES, D. RECORD INFORMATION ONLY, WHERE SUBSURFACE UTILITIES MAY EXIST THAT ARE NOT SHOWN, UNLESS OTHERWISE LABELED AS ABOVE, THIS SURVEY REPRESENTS QUALITY LEVEL C. UTILITIES MAY EXIST THAT ARE NOT SHOWN, UNLESS OTHERWISE LABELED AS ABOVE, THIS SURVEY REPRESENTS QUALITY LEVEL C. UTILITIES MAY EXIST THAT ARE NOT SHOWN, UNLESS OTHERWISE LABELED AS ABOVE, THIS SURVEY REPRESENTS QUALITY LEVEL C. UTILITIES MAY EXIST THAT ARE NOT SHOWN, UNLESS OTHERWISE LABELED AS ABOVE, THIS SURVEY REPRESENTS QUALITY LEVEL C. UTILITIES MAY EXIST THAT ARE NOT SHOWN, UNLESS OTHERWISE LABELED AS ABOVE, THIS SURVEY REPRESENTS QUALITY LEVEL C. UTILITIES MAY EXIST THAT DEDITIFIED ON FIRM COMMUNITY PAREL 11000100505C, EFFECTIVE DATE SEPTEMBER 27, 2010.
 AS OF MAY 31, 2018, THE PROPERTY IS ZONED RA-1 AS DEDITIFIED ON THE ZONING MAP FROM DISTRICT OF COLUMBIAS OFFICE OF ZONING (HTE: / MARDIAM PERMITTED FLOOR AREA RATIOS, AND MAXINUM BUILDING HERMITTED FLOOR AREA RATIOS, AND MAXINUM BUILDING HERMITTED FLOOR AREA RATIOS, AND MAXINUM GOFFICE.
</u

©2018 Torti Gallas Urban | 1326 H Street, NE Second Floor | Washington, DC 20002 | 202.232.3132



November 19th, 2018



Existing Conditions 3836 - 3848 SOUTH CAPITOL STREET, SE

C01