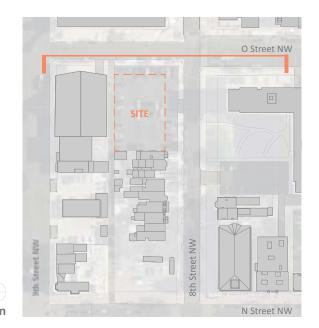
Context



Project Site 1336 8th St NW

South Side of O St NW between 7th & 9th Streets



Key Plan

8TH & O STREETS, N.W.





Context Photographs architects

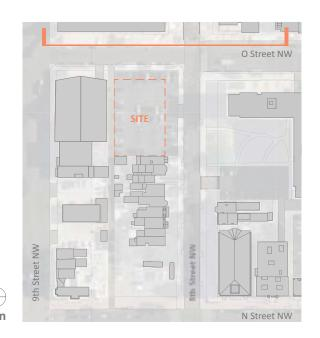
EXHIBIT NO.26A2

Context



copyright, © 2016 | sba, PC

North Side of O St NW between 9th & 7th Streets



Key Plan

8TH & O STREETS, N.W.





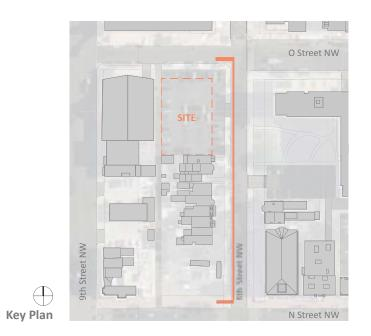
Context Photographs architects

Context



copyright, © 2016 | sba, PC

West Side of 8th St NW between O & M Streets



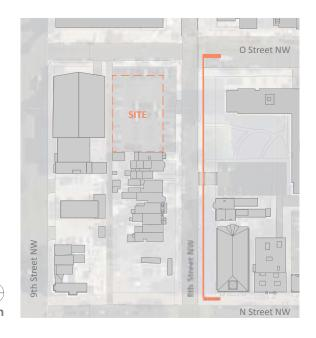
8TH & O STREETS, N.W. ROADSIDE



Context Photographs architects



East Side of 8th St NW between O & N Streets



Key Plan

8TH & O STREETS, N.W.

WASHINGTON, DC

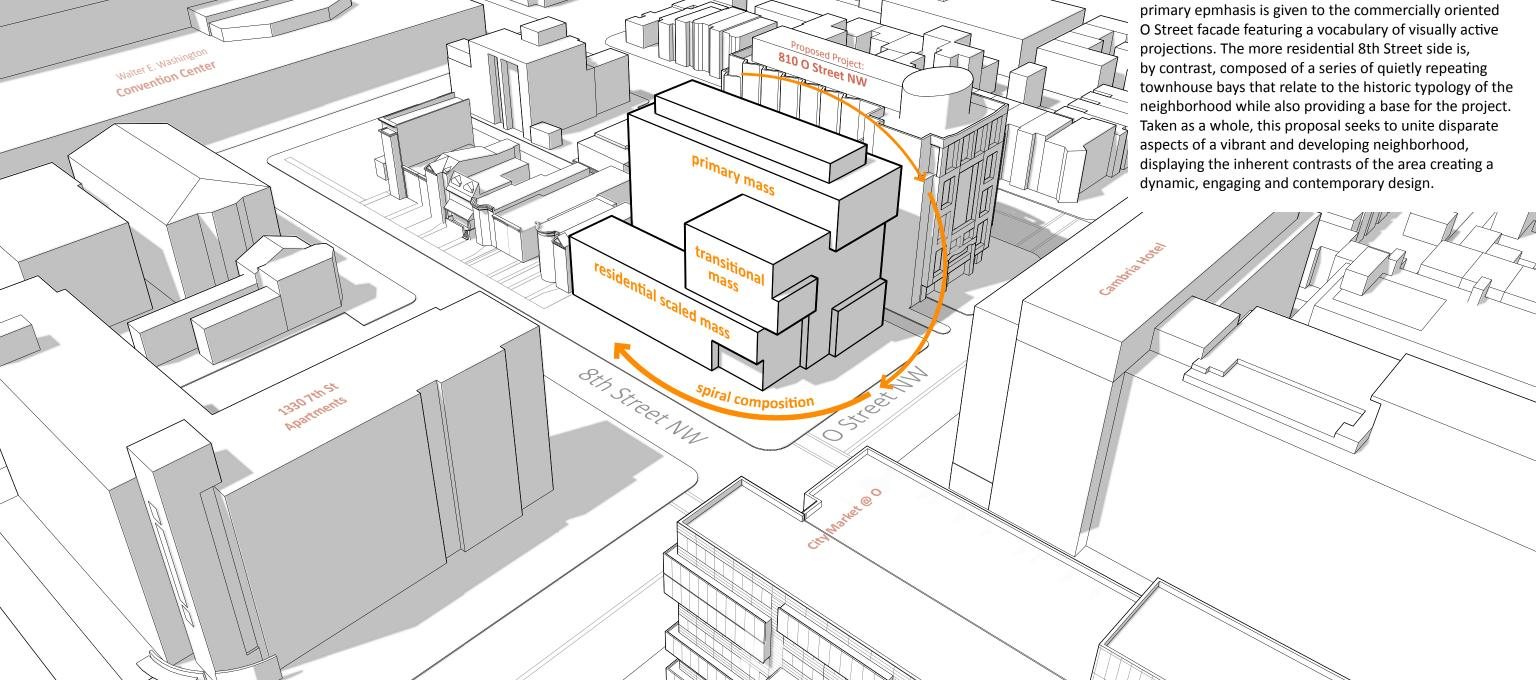




Context Photographs architects

Concept Statement

This project operates as a bridge connecting two distinct scales of building in the neighborhood; the larger developments to the north, east and west and the much smaller residential townhouses to the south along 8th Street. In accord with the district's Comprehensive Plan,



copyright, © 2016 | sba, PC

Conceptual Massing Model

8TH & O STREETS, N.W.





Conceptual Massing