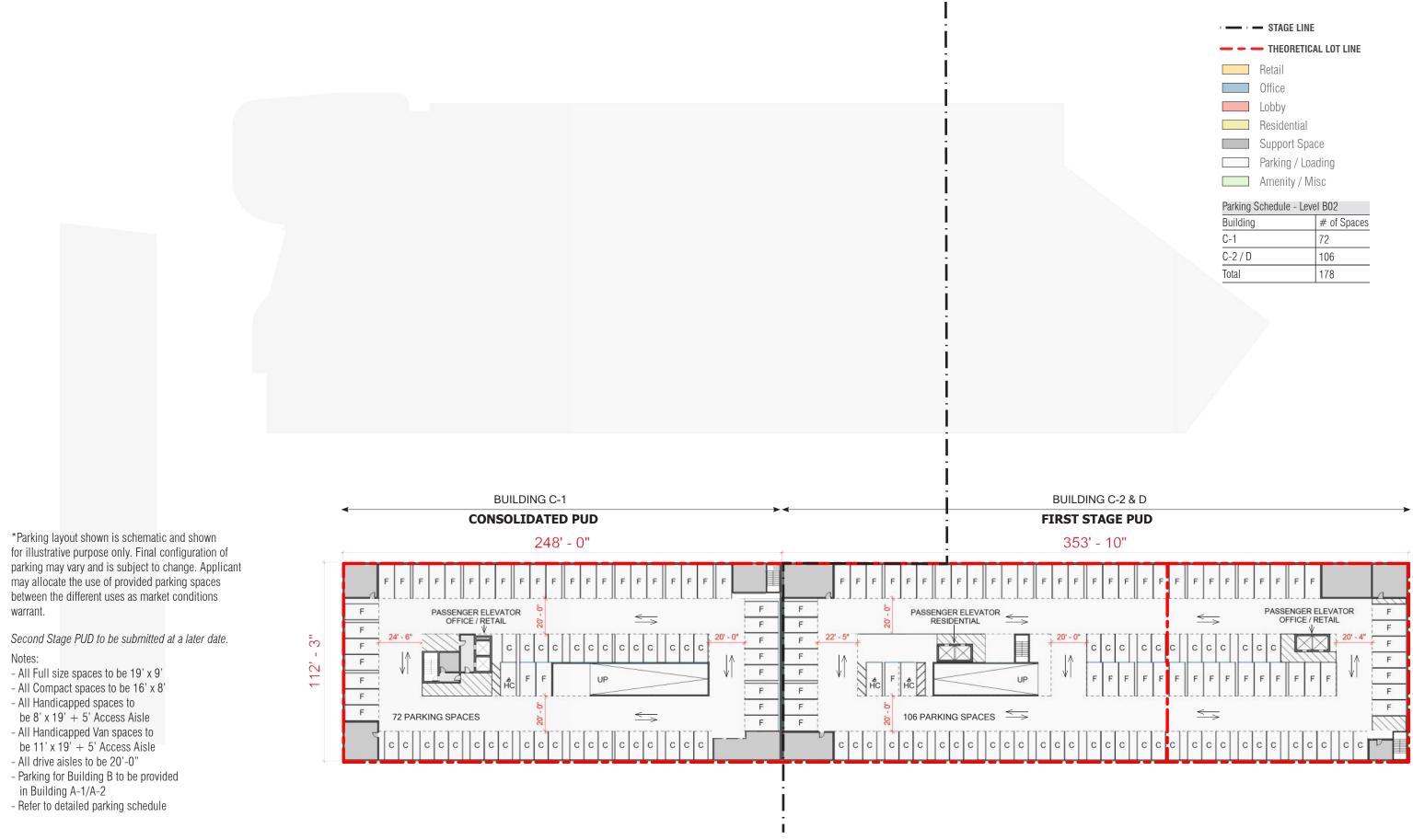


# Building Plans, Sections & Elevations - Phase II



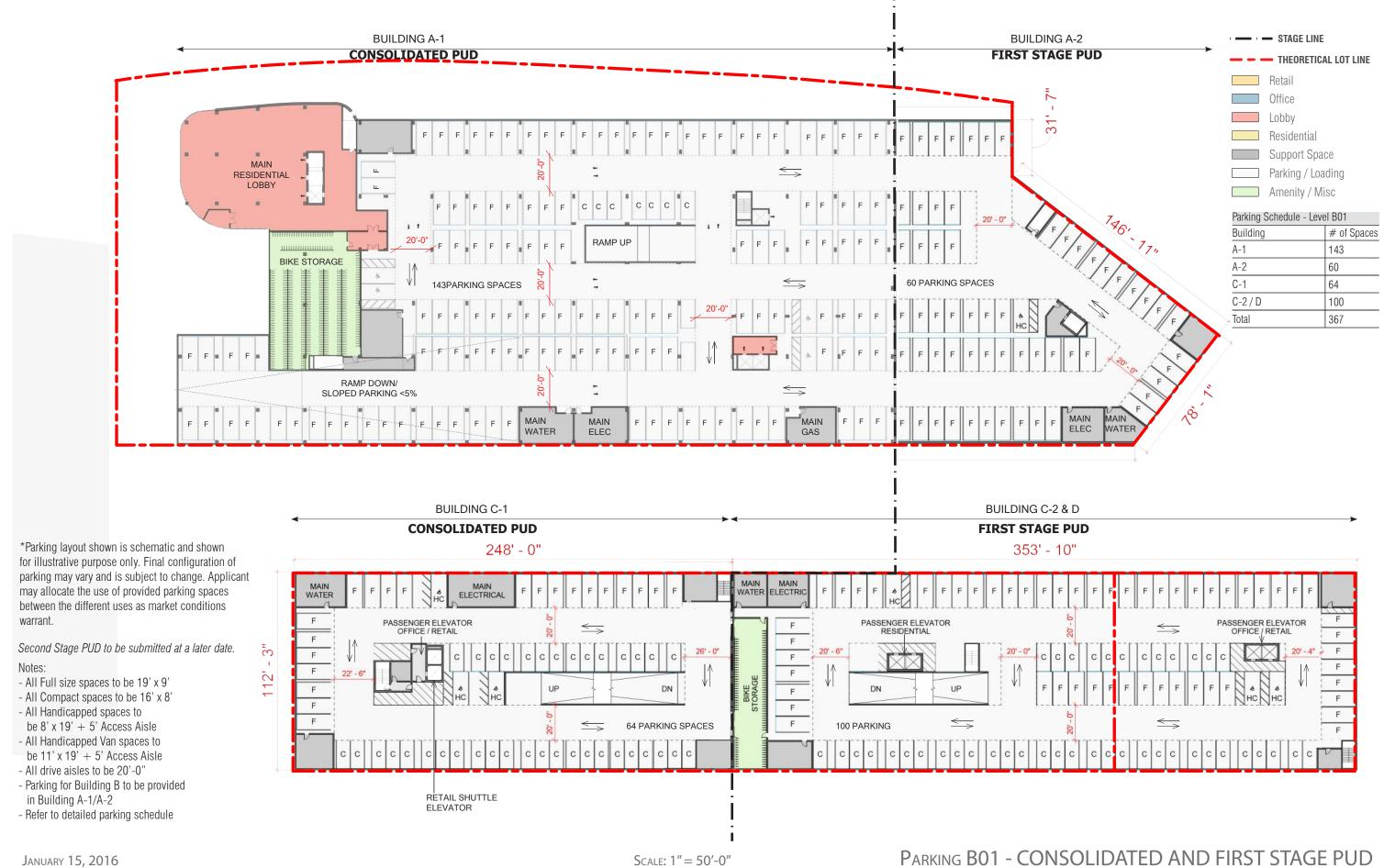


PARKING BO2 - CONSOLIDATED AND FIRST STAGE PUD

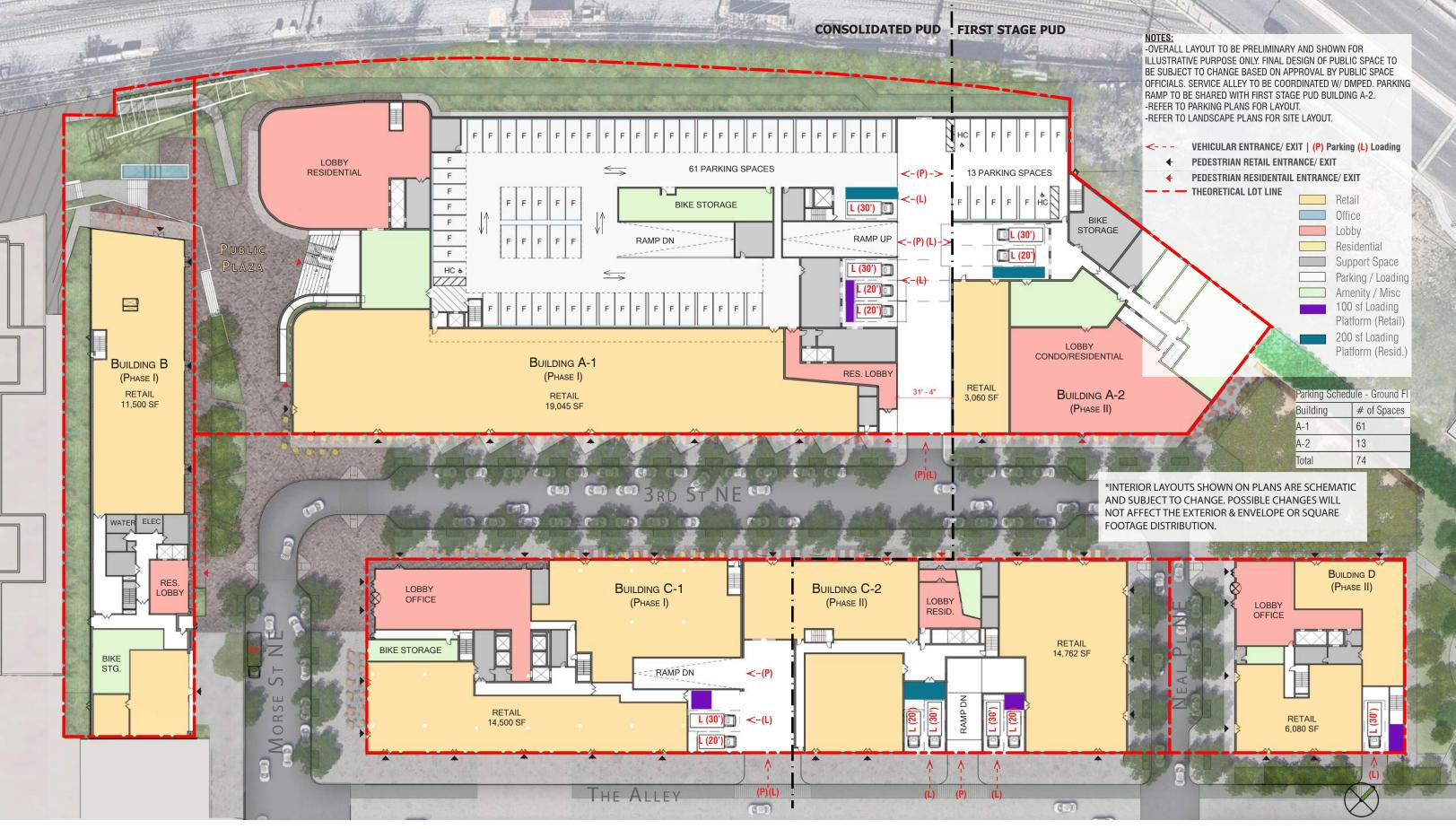
Scale: 1" = 50'-0"



JANUARY 15, 2016



67 KETTLER



GROUND FLOOR PO1 - CONSOLIDATED AND FIRST STAGE PUD

Scale: 1" = 50'-0"

JANUARY 15, 2016







January 15, 2016

Scale: 1'' = 50'-0''

SECOND FLOOR - CONSOLIDATED AND FIRST STAGE PUD





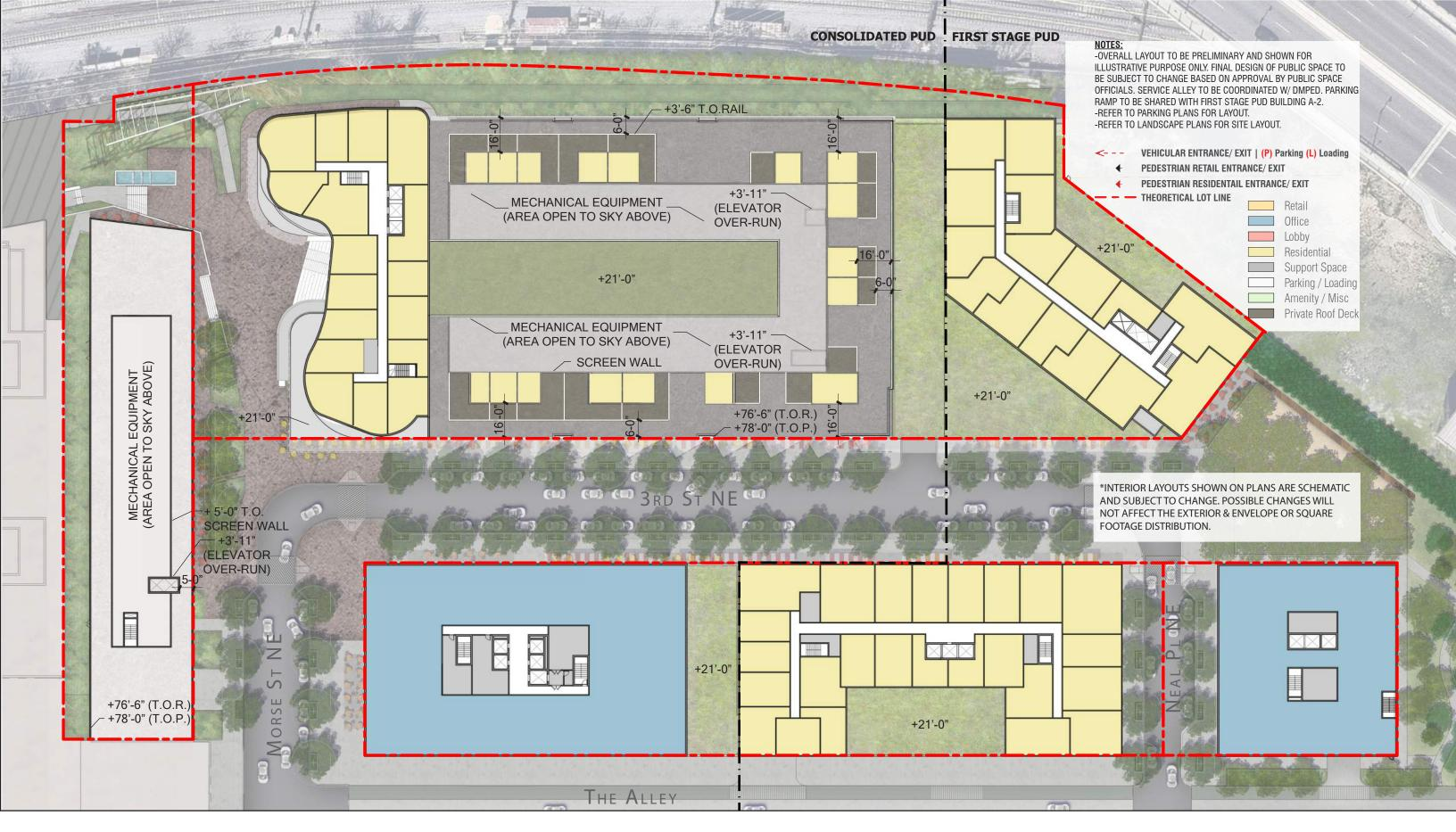
3RD-6TH FLOOR - CONSOLIDATED AND FIRST STAGE PUD

Scale: 1" = 50'-0"

JANUARY 15, 2016



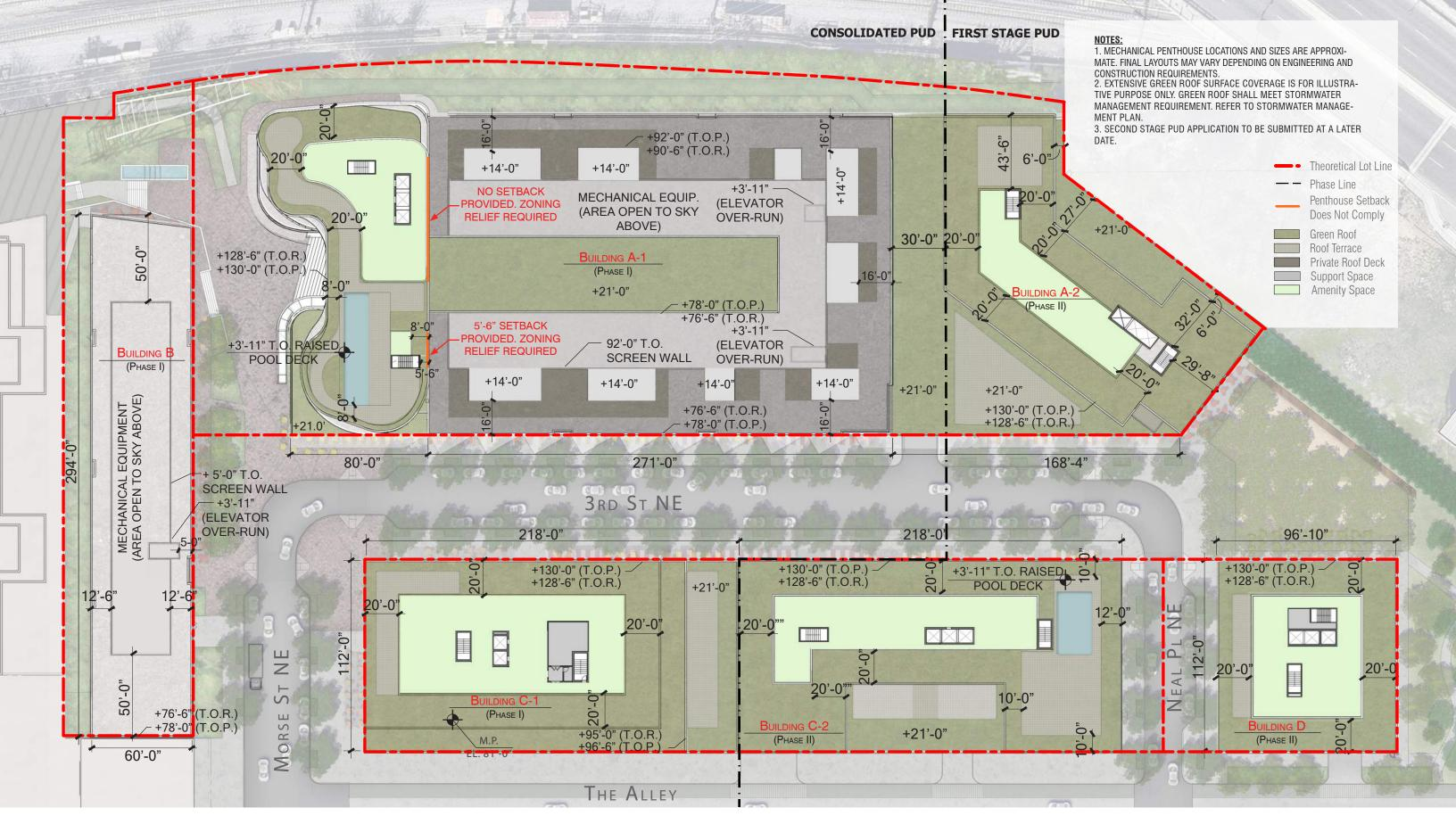




JANUARY 15, 2016 SCALE: 1" = 50'-0"

7TH-11TH FLOORS - CONSOLIDATED AND FIRST STAGE PUD





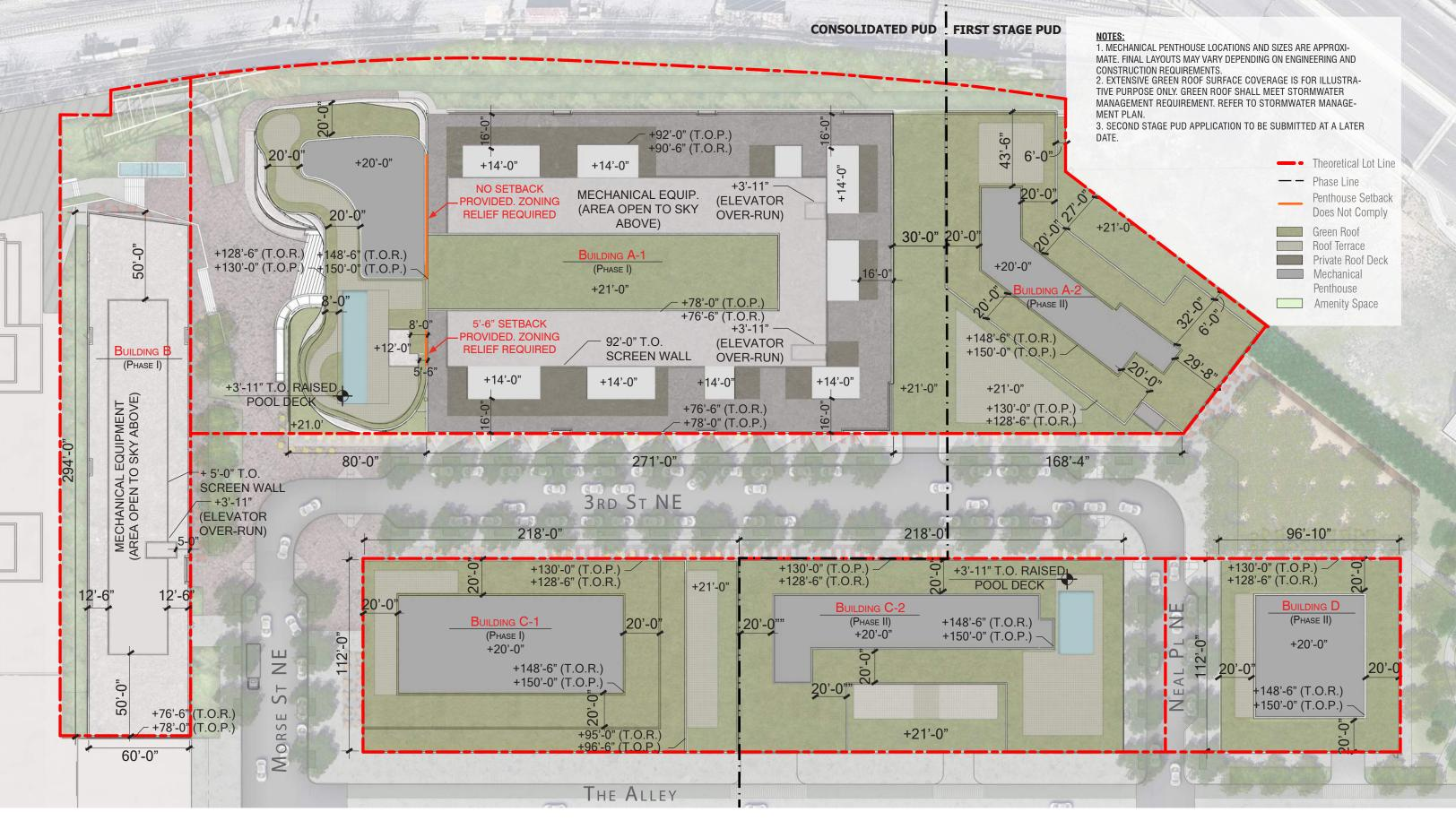
ROOF PLAN - CONSOLIDATED AND FIRST STAGE PUD

Scale: 1'' = 50' - 0''

January 15, 2016







JANUARY 15, 2016

Scale: 1'' = 50'-0''

UPPER ROOF PLAN - CONSOLIDATED AND FIRST STAGE PUD



- · · · · LOT LINE
- · · · · PHASE LINE
RESIDENTIAL
AMENITY
RETAIL
OFFICE
MECHANICAL
LOBBY
LOADING/SUPPORT SPACE

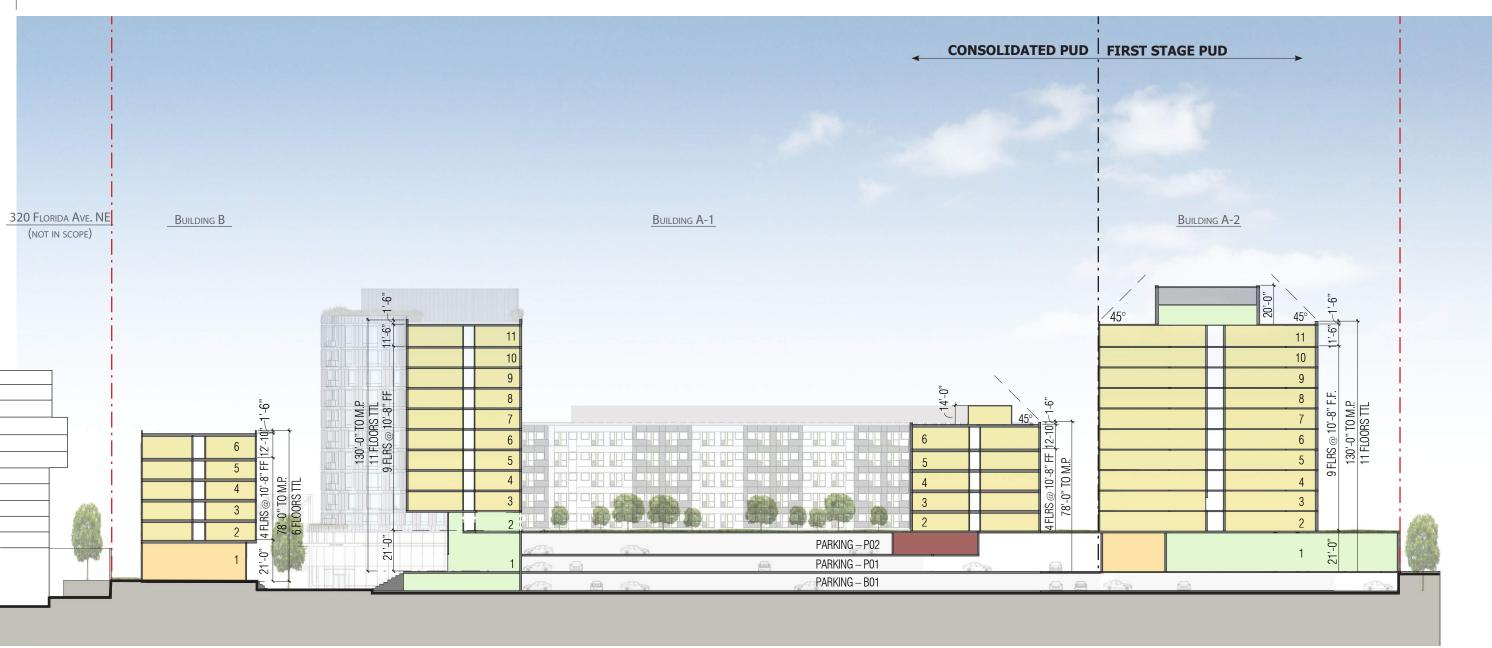
### NOTE:

REFERE TO ZONING DIAGRAMS FOR LOCATION OF MEASURING POINTS.
SPOT ELEVATIONS FOR THOSE DRAWINGS ARE ASSUMED TO BE +0.00' AND TAKEN FROM THE FOLLOWING MEASURING POINTS

BUILDINGS A-1 & A-2: 80.0' (THIRD STREET NE)
BUILDING B: 74.0' (SECTION THIRD STREET NE & MORSE STREET NE)
BUILDINGS C-1 & C-2: 81.0' (3RD STREET NE)
BUILDING D: 84.0' (NEAL PLACE NE)



KEY PLAN



SCALE: 1" = 50'-0"

January 15, 2016



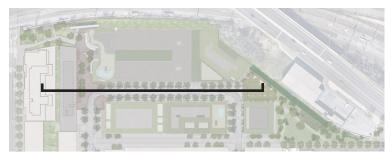
Overall N-S Section 1

- · - · LOT LINE
- · - · PHASE LINE
RESIDENTIAL
AMENITY
RETAIL
OFFICE
MECHANICAL
LOBBY
LOADING/SUPPORT SPACE

### NOTE:

REFERE TO ZONING DIAGRAMS FOR LOCATION OF MEASURING POINTS.
SPOT ELEVATIONS FOR THOSE DRAWINGS ARE ASSUMED TO BE +0.00' AND TAKEN FROM THE FOLLOWING MEASURING POINTS

BUILDINGS A-1 & A-2: 80.0' (THIRD STREET NE)
BUILDING B: 76.0' (SECTION THIRD STREET NE & MORSE STREET NE)
BUILDINGS C-1 & C-2: 81.0' (3RD STREET NE)
BUILDING D: 84.0' (NEAL PLACE NE)



KEV PLAN



January 15, 2016 Overall N-S Section 2

### 

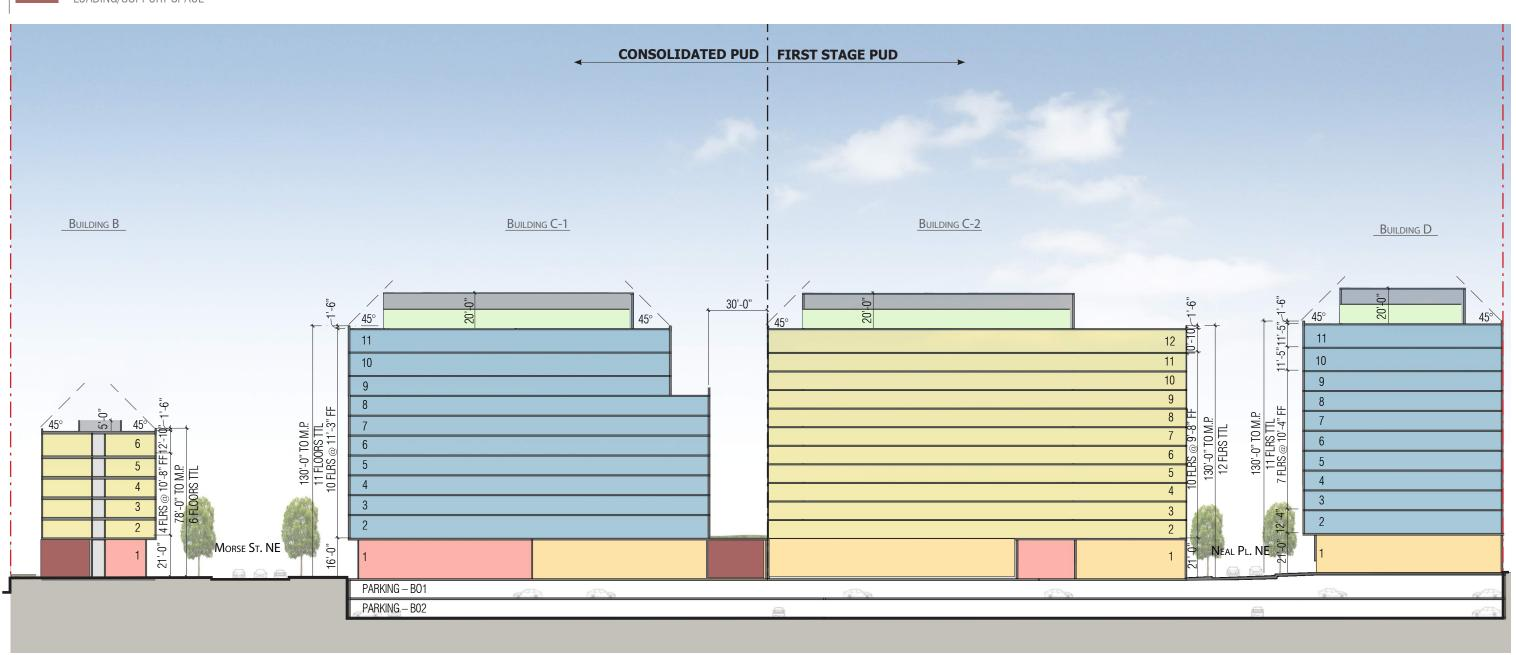
#### NOTE:

REFERE TO ZONING DIAGRAMS FOR LOCATION OF MEASURING POINTS.
SPOT ELEVATIONS FOR THOSE DRAWINGS ARE ASSUMED TO BE +0.00' AND TAKEN FROM THE FOLLOWING MEASURING POINTS

BUILDINGS A-1 & A-2: 80.0' (THIRD STREET NE)
BUILDING B: 76.0' (SECTION THIRD STREET NE & MORSE STREET NE)
BUILDINGS C-1 & C-2: 81.0' (3RD STREET NE)
BUILDING D: 84.0' (NEAL PLACE NE)



KEY PLAN



OVERALL N-S SECTION 3

Scale: 1" = 50'-0"

January 15, 2016



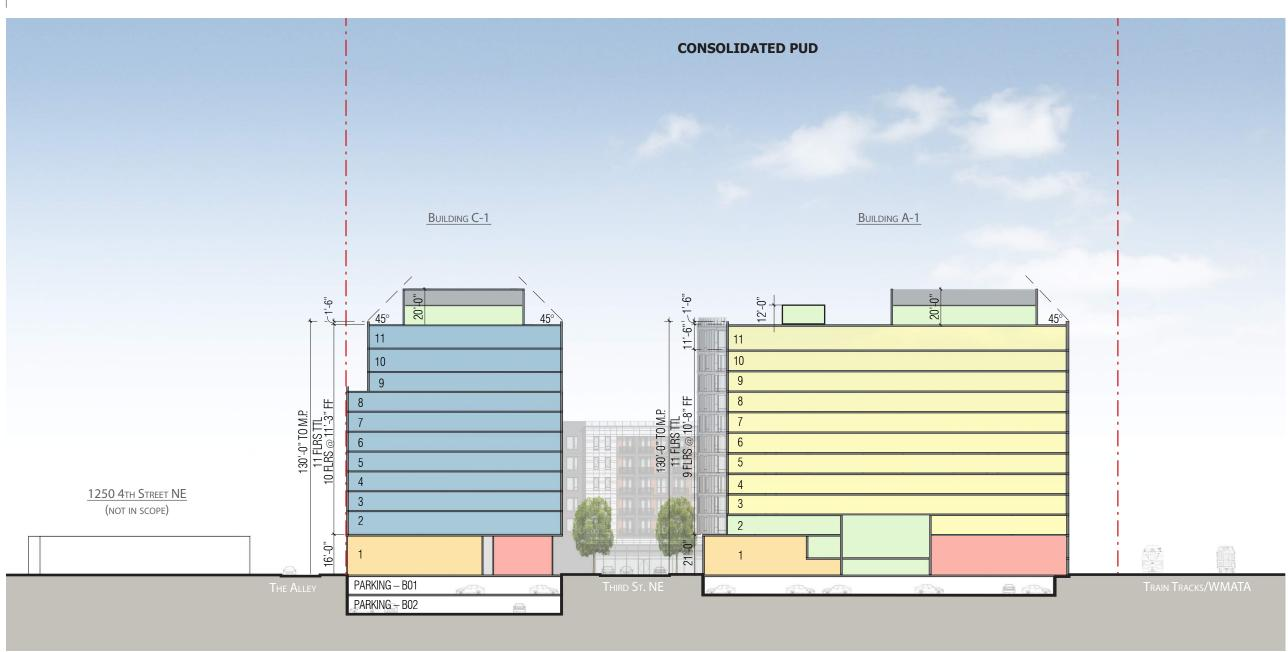
### NOTE:

REFERE TO ZONING DIAGRAMS FOR LOCATION OF MEASURING POINTS. SPOT ELEVATIONS FOR THOSE DRAWINGS ARE ASSUMED TO BE +0.00' AND TAKEN FROM THE FOLLOWING MEASURING POINTS

BUILDINGS A-1 & A-2: 80.0' (THIRD STREET NE)
BUILDING B: 74.0' (SECTION THIRD STREET NE & MORSE STREET NE)
BUILDINGS C-1 & C-2: 81.0' (3RD STREET NE)
BUILDING D: 84.0' (NEAL PLACE NE)



KEV DIA



January 15, 2016 Overall E-W Section 1

- · — · LOT LINE
- · — · PHASE LINE
RESIDENTIAL
AMENITY
RETAIL
OFFICE
MECHANICAL
LOBBY
LOADING/SUPPORT SPACE

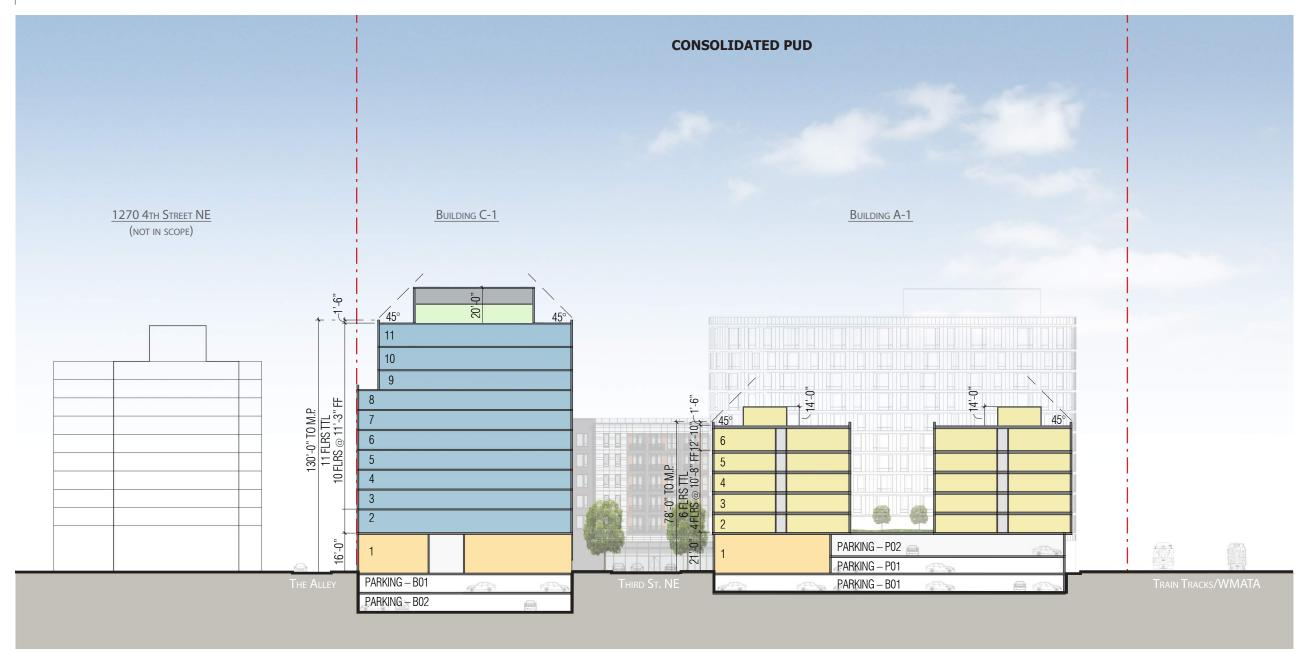
### NOTE:

REFERE TO ZONING DIAGRAMS FOR LOCATION OF MEASURING POINTS.
SPOT ELEVATIONS FOR THOSE DRAWINGS ARE ASSUMED TO BE +0.00' AND TAKEN FROM THE FOLLOWING MEASURING POINTS

BUILDINGS A-1 & A-2: 80.0' (THIRD STREET NE)
BUILDING B: 74.0' (SECTION THIRD STREET NE & MORSE STREET NE)
BUILDINGS C-1 & C-2: 81.0' (3RD STREET NE)
BUILDING D: 84.0' (NEAL PLACE NE)



Key Pla



OVERALL E-W SECTION 2

Scale: 1" = 50'-0"

January 15, 2016

