680 Rhode Island Ave, NE

Washington DC

PUD Application



PROPERTY OWNER B + R Associates LP

DEVELOPMENT TEAM

DEVELOPER / APPLICANT MRP Rhode Island Avenue Investors LLC

LAND USE COUNSEL Goulston & Storrs

ARCHITECT SK&I Architectural Design Group, LLC

CIVIL ENGINEER Bowman Consulting

TRAFFIC CONSULTANT Gorove / Slade

LANDSCAPE ARCHITECT Oculus

MRP|REALTY

680 Rhode Island Ave. | Washington, DC

February 26, 2016

0.00



DRAWING INDEX

0.01 Sheet List 0.02 Location Map 0.03 Surveyor's Plat 0.04 Site Plan 0.05 Context	
0.04 Site Plan	
0.04 Site Plan	ı
010 1 0110 1 1011	
0.05 Context	П
	ı
0.06 Context	ı
0.06 Context	ı
0.07 Context	ı

_	L1.01	Illustrative Site Plan
ш	L1.02	Urban Fabric Diagram
STAGE 1	L1.03	Public Space Diagram
E	L1.04	Public Framework Diagram
٠,	L1.05	Vehicular Circulation
	L1.06	Pedestrian Circulation
	L1.07	Cycle Circulation
	L1.08	Grading Plan
	L1.09	Bryant Street Park Respite
	L1.10	Bryant Street Park - Every Day Use
	L1.11	Bryant Street Park - Special Events
	L1.12	Bryant Street Park - Entertainment
	L1.13	Bryant Street Park - Art in the Park
	L1.14	Bryant Street Trail Improvements
	L1.15	Access Staircase
	L1.16	Lighting Plan
	L1.17	Streetscape Sections
	L1.18	Streetscape Sections
	L1.19	Streetscape Sections
	L1.20	Green Area Ratio Calculations
	L2.01	Illustrative Site Plan - Phase 1 Interim Condition
2	L2.02	Grading P Ian - Phase 1 Interim Condition

	L2.01	Illustrative Site Plan - Phase 1 Interim Condition
2	L2.02	Grading P Ian - Phase 1 Interim Condition
띯	L2.03	Site Plan Enlargement
STAGE	L2.02	Grading Plan - Block 1 Interim Condition
လ	L2.03	Site Plan Enlargement
	L2.04	Landscape Elements - Urban Spaces
	L2.05	Landscape Elements - Site Furnishings
	L2.06	Landscape Elements - Planting Character Images
	L2.07	Landscape Elements - Planting Character Images
	L2.08	Architectural Elements - Temporary installations
	L2.09	Green area Calculations - Phase 1

	0.10	Development Data	
2	0.11	Block 1A and 1B Affordable Unit Mix	2
9	0.21	Site Aerial	9
STAGE 2	0.22	Site Aerial	STAGE 2
0)	0.23	Site Aerial	0)
	0.24	Site Aerial	
	0.30	Site Phasing Plan	
	0.40	Block Measuring Point Plan	
	1.001	Block 1& 5b Development Data	
	1.101	Block 1A and 1B Garage Plan Level G3	
	1.102	Block 1A and 1B Garage Plan Level G2	
	1.103	Block 1A and 1B Garage Plan Level G1	
	1.104	Block 1A and 1B 1st Floor Plan	
	1.105	Block 1A and 1B 2nd Floor Plan	
	1.106	Block 1A and 1B 3rd-7th Floor Plan	
	1.107	Block 1A and 1B Roof Plan	
	1.108	Block 5B Garage Plan Level G2	
	1.109	Block 5B First Floor /Garage Plan Level G1	
	1.110	Block 5B Mezzanine Garage Plan Level	
	1.111	Block 5B 2nd Floor Plan	
	1.112	Block 5B 2nd - 6th Floor Plan	
	1.113	Block 5B 7th Floor Plan	
	1.114	Block 5B Roof Plan	
	1.201	Perspective	
	1.202	Not Used	
	1.203	Not Used	
	1.204	Not Used	
	1.205	Not Used	
	1.206	Not Used	
	1.207	Not Used	
	1.221	Block 1A Elevations	
	1.222	Block 1A Elevations	
	1.223	Block 1A Elevations	
	1.224	Block 1A Elevations	
	1.225	Block 1A Elevations	
	1.226	Block 1A Elevations	
	1.227	Block 1B Elevations	
	1.228	Block 1B Elevations	
	1.229	Block 1B Elevations	
	1.230	Block 1B Elevations	
	1.231	Block 1B Elevations	
	1.232	Block 1B Elevations	
	1.233	Block 1B Elevations	
	1.234	Block 5B Elevations	
	1.235	Block 5B Elevations	
	1.236	Block 5B Elevations	
	1.237	Block 5B Elevations	
	1.238	Block 5B Elevations	
	1.239	Block 5B Elevations	
	1.240	Block 5B Elevations	

_					
7	1.241	Building 1A Signage	-	2.001	Block 2 Development Data
ш	1.301	Building 1A Sections	i iii	2.101	Block 2 Garage Plan Level 1
g	1.302	Building 1B Sections	PA G	2.102	Block 2 First Floor Plan
STAGE	1.303	Building 5B Sections	ST	2.103	Block 2 2nd Floor Plan
,	1.501	Block 1A Facade Details	- 0,	2.104	Block 2 3rd-7th Floor Plan
	1.502	Block 1A Facade Details		2.105	Block 2 Roof Plan
	1.503	Block 1B Facade Details		2.301	Block 2 Sections
	1.504	Block 1B Facade Details		3.001	Block 3 Development Data
	1.505	Block 5B Facade Details		3.101	Block 3 Garage Plan Level G3
	1.506	Block 5B Facade Details		3.102	Block 3 Garage Plan Level G2
	1.507	Block 1A Architectural Elements		3.103	Block 3 Garage Plan Level G1
	1.508	Block 1A Architectural Elements		3.104	Block 3 First Floor Plan
	1.509	Block 1B Architectural Elements		3.105	Block 3 2nd Floor Plan
	1.510	Block 1B Architectural Elements		3.106	Block 3 3rd-7th Floor Plan
	1.511	Block 5B Architectural Elements		3.107	Block 3 Roof Plan
	1.512	Block 5B Architectural Elements		3.301	Block 3 Sections
	1.513	Material Options		4.001	Block 4 Development Data
	1.514	LEED Checklist - Block 1-A		4.101	Block 4 Garage Plan Level G2
	1.515	LEED Checklist - Block 1-B		4.102	Block 4 Garage Plan Level G1
	1.516	LEED Checklist - Block 5-B		4.103	Block 4 First Floor Plan
	1.520	Precedents	_	4.104	Block 4 2nd Floor Plan
	1.521	Precedents		4.105	Block 4 3rd-7th Floor Plan
_				4.100	DIOCK 4 SIG-7III FIGOT FIAIT

2.301	Block 2 Sections
3.001	Block 3 Development Data
3.101	Block 3 Garage Plan Level G3
3.102	Block 3 Garage Plan Level G2
3.103	Block 3 Garage Plan Level G1
3.104	Block 3 First Floor Plan
3.105	Block 3 2nd Floor Plan
3.106	Block 3 3rd-7th Floor Plan
3.107	Block 3 Roof Plan
3.301	Block 3 Sections
4.001	Block 4 Development Data
4.101	Block 4 Garage Plan Level G2
4.102	Block 4 Garage Plan Level G1
4.103	Block 4 First Floor Plan
4.104	Block 4 2nd Floor Plan
4.105	Block 4 3rd-7th Floor Plan
4.106	Block 4 Roof Plan
4.301	Block 4 Sections
5.001	Block 5-A Development Data
5.101	Block 5-A Garage Plan Level G2
5.102	Block 5-A Garage Plan Level G1
5.103	Block 5-A First Floor Plan
5.104	Block 5-A 2nd Floor Plan
5.105	Block 5-A 3rd-6th Floor Plan
5.106	Block 5-A 7th Floor Plan
5.107	Block 5-A Roof Plan
5.301	Block 5-A Sections
6.001	Block 6 Development Data
6.101	Block 6 Garage Plan Level G2
6.102	Block 6 Garage Plan Level G1
6.103	Block 6 First Floor Plan
6.104	Block 6 2nd Floor Plan
6.105	Block 6 3rd-7th Floor Plan
6.106	Block 6 Roof Plan
6.301	Block 6 Sections
7.101	Site Section
7.102	Site Section
7.103	Site Section
7.104	Site Section

	C-1	General Notes
ш	C-2	Existing Conditions
Ō	C-3	Stage 1 Overall Site Plan
STAGE 1	C-4	Stage 1 Site Plan (1 of 2)
တ	C-5	Stage 1 Site Plan (2 of 2)
	C-6	Stage 1 Overall Grading Plan
	C-7	Stage 1 Overall Utility Plan
	C-8	Overall Stormwater Management Plan
	C-9	Overall Lot Area
	C-10	Blocks Area

円 C-12 Stage 2 Grading Plan	
C-13 Stage 2 Utility Plan	
D	

Updated Sheet New Sheet

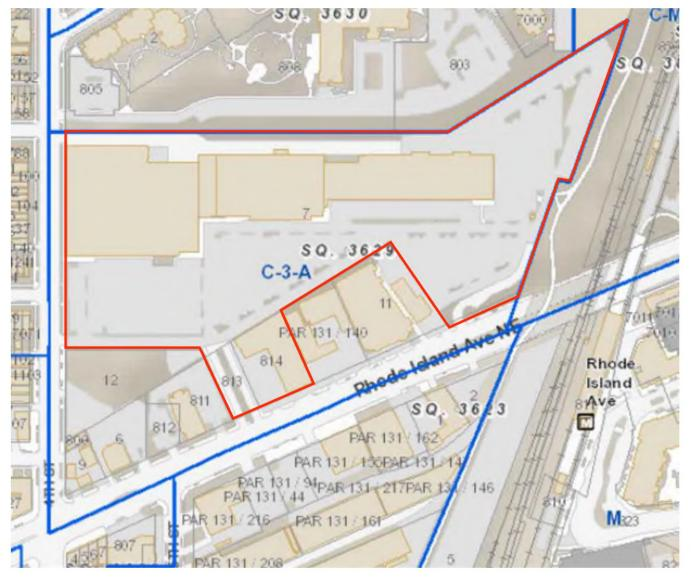


680 Rhode Island Ave. | Washington, DC

February 26, 2016









MRP|REALTY

680 Rhode Island Ave. | Washington, DC

□o □ation Ma □

February 26, 2016

0.02

SK+I



 $\boldsymbol{M}\,\boldsymbol{R}\,\boldsymbol{P} \mid \boldsymbol{R}\,\boldsymbol{E}\,\boldsymbol{A}\,\boldsymbol{L}\,\boldsymbol{T}\,\boldsymbol{Y}$ 680 Rhode Island Ave. | Washington, DC 0.03 February 26, 2016 □□r□□ors □at

SK+I





A. The Vantage Residences



B. Metro Stairs



C. Site from Metro Stairs



D. Rhode Island Avenue Row Apartments



E. 4th and Rhode Island



F. Metro Bridge



MRP|REALTY



H. Greater Mt. Calvary Holy Church



J. Silos on Rhode Island Ave.



KEY PLAN

0.05

680 Rhode Island Ave. | Washington, DC

February 26, 2016

Cont⊡t













B. Metro Bridge

C. Metro











D. Retaining wall

E. Retaining wall

F. Retaining wall

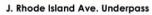















0.06

680 Rhode Island Ave. | Washington, DC

February 26, 2016

Cont⊡t





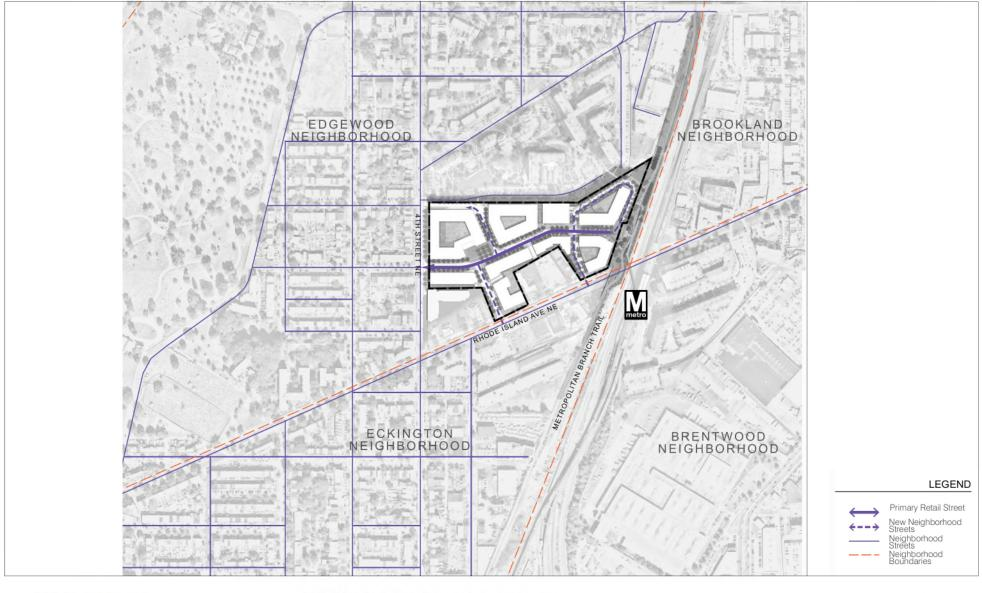
MRPIREALTY
680 Rhode Island Ave. Washington, DC
Contact and stria actions

CV. I

SK+I



MRP | REALTY 680 Rhode Island Ave. | Washington, DC | February 26, 2016 | L1.01 | L1.0



MRP REALTY

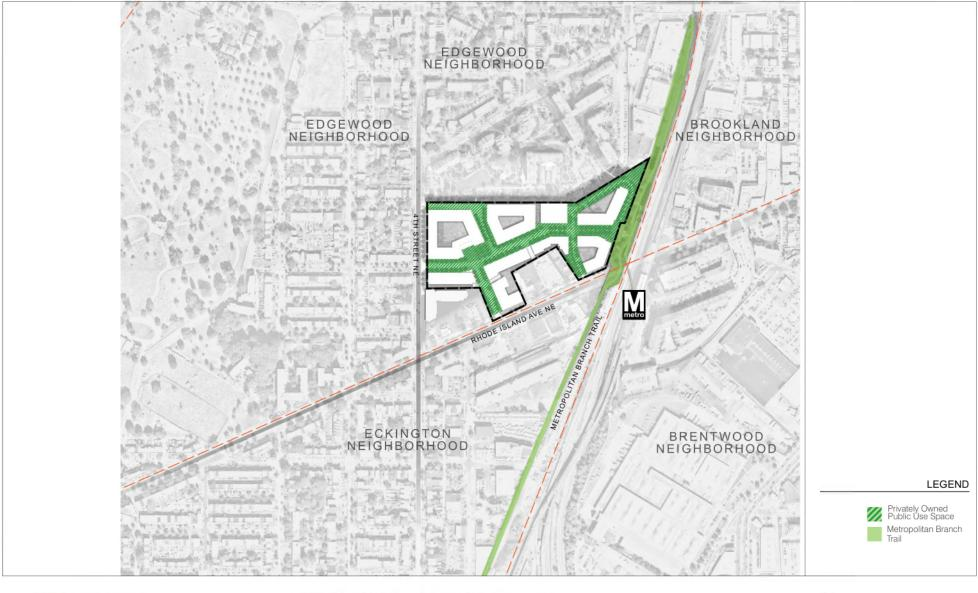
680 Rhode Island Ave. | Washington, DC

February 26, 2016

L1.02

SK+1 OCULUS

URBAN FABRIC DIAGRAM



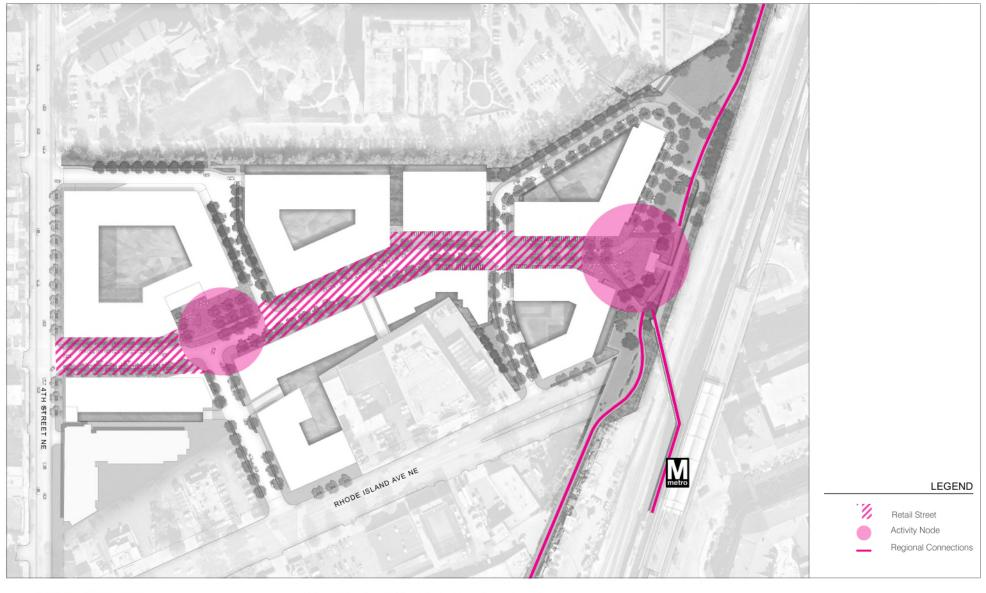
MRPIREALTY

680 Rhode Island Ave. Washington, DC

February 26, 2016

L1.03

PUBLIC SPACE DIAGRAM



MRP REALTY

680 Rhode Island Ave. Washington, DC

PUBLIC FRAMEWORK DIAGRAM

O' 125'

O' 125'