680 Rhode Island Ave, NE

Washington DC

PUD Application



PROPERTY OWNER B + R Associates LP

DEVELOPMENT TEAM

DEVELOPER / APPLICANT MRP Rhode Island Avenue Investors LLC

LAND USE COUNSEL Goulston & Storrs

ARCHITECT SK&I Architectural Design Group, LLC

CIVIL ENGINEER Bowman Consulting

TRAFFIC CONSULTANT Gorove / Slade

LANDSCAPE ARCHITECT Oculus

MRP|REALTY

680 Rhode Island Ave. | Washington, DC

September 28, 2015

0.00



EXHIBIT NO.14A1

DRAWING INDEX

	_	0.00	Cover Sheet
	끯	0.01	Sheet List
	Ä	0.02	Sheet List Location Map
		0.03	Surveyor's Plat
		0.04	Site Plan
		0.05	Context
l		0.06	Context

	L1.01	Illustrative Site Plan
Ш	L1.02	Public Framework Diagram
9	L1.03	Vehicular Circulation
STAGE 1	L1.04	Pedestrian Circulation
0)	L1.05	Bicycle Circulation
	L1.06	Grading Plan
	L1.07	Metropolitan Branch Trail Improvements
	L1.08	Adjacent Property Connection Detail 1
	L1.09	Adjacent Property Connection Detail 2
	L1.10	Adjacent Property Connection Character Images
	L1.11	Streetscape Sections
	L1.12	Streetscape Sections
	L1.13	Streetscape Sections
	L1.14	Streetscape Sections
	L1.15	Streetscape Sections
	L1.16	Green Area Ratio Calculations

	L2.01	Illustrative Site Plan-Block 1 Interim Condition		
2	L2.02	Grading Plan - Block 1 Interim Condition		
18	L2.03	Site Plan Enlargement		
STAGE	L2.04	Landscape Elements - Plaza		
S	L2.05	Landscape Elements - Hardscape		
	L2.06	Landscape Elements - Site Furnishings		
	L2.07	Architectural Elements - Temporary Installation		
	L2.08	Planting Palette - Street Trees		
	L2.09	Green area Calculations - Block 1		

	0.10	Development Data		1 2 004	Black 2 Development Data
2	0.11	Block 1A and 1B Affordable Unit Mix	_	2.001	Block 2 Development Data
STAGE	0.11	Site Aerial	STAGE	2.101	Block 2 Garage Plan Level 1
∣ĕ	0.21	Site Aerial	Ιĕ	2.102	Block 2 First Floor Plan
\ \cdots	0.22	Site Aerial	\ \ \	2.103	Block 2 2nd Floor Plan
	0.23			2.104	Block 2 3rd-7th Floor Plan
	0.24	Site Aerial		2.105	Block 2 Roof Plan
		Site Phasing Plan		2.301	Block 2 Sections
	0.40	Block Measuring Point Plan		3.001	Block 3 Development Data
	1.001	Block 1 Development Data Block 1A and 1B Garage Plan Level 3 Block 1A and 1B Garage Plan Level 2		3.101	Block 3 Garage Plan Level 3
	1.101			3.102	Block 3 Garage Plan Level 2
	1.102			3.103	Block 3 Garage Plan Level 1
	1.103	Block 1A and 1B Garage Plan Level 1		3.104	Block 3 First Floor Plan
	1.104	Block 1A and 1B 1st Floor Plan		3.105	Block 3 2nd Floor Plan
	1.105	Block 1A and 1B 2nd Floor Plan		3.106	Block 3 3rd-7th Floor Plan
	1.106	Block 1A and 1B 3rd-7th Floor Plan Block 1A and 1B Roof Plan		3.107	Block 3 Roof Plan
	1.107			3.301	Block 3 Sections
	1,201	Perspective		4.001	Block 4 Development Data
	1.202	Perspective		4.101	Block 4 Garage Plan Level 2
	1.203	Perspective		4.102	Block 4 Garage Plan Level 1
	1.204	Perspective		4.103	Block 4 First Floor Plan
	1.221	Block 1A Elevations		4.104	Block 4 2nd Floor Plan
	1.222	Block 1A Elevations		4.105	Block 4 3rd-7th Floor Plan
	1.223	Block 1A Elevations		4.106	Block 4 Roof Plan
	1.224	Block 1A Elevations		4,301	Block 4 Sections
	1.225	Block 1A Elevations		5,001	Block 5 Development Data
	1.226	Block 1A Elevations		5.101	Block 5 Garage Plan Level 3
	1.227	Block 1B Elevations		5.102	Block 5 Garage Plan Level 2
	1.228			5.103	Block 5 Garage Plan Level 1
	1.229			5.104	Block 5 First Floor Plan
	1.230			5.105	Block 5 2nd Floor Plan
	1.231			5.106	Block 5 3rd-6th Floor Plan
	1.232	Block 1B Elevations		5,107	Block 5 7th Floor Plan
	1,233	Block 1B Elevations		5,108	Block 5 Roof Plan
	1.234	Building Signage		5,301	Block 5 Sections
	1.301	Building 1A Sections		6.001	Block 6 Development Data
	1.302	Building 1B Sections		6.101	Block 6 Garage Plan Level 2
	1.501	Block 1A Facade Details		6,102	Block 6 Garage Plan Level 1
	1.502	Block 1A Facade Details		6.103	Block 6 First Floor Plan
	1.503	Block 1B Facade Details		6.104	Block 6 2nd Floor Plan
	1.504	Block 1B Facade Details		6.105	Block 6 3rd-7th Floor Plan
	1.505	Block 1A Architectural Elements		6.106	Block 6 Roof Plan
	1.506	Block 1A Architectural Elements Block 1B Architectural Elements Block 1B Architectural Elements		6.301	Block 6 Sections
	1.507			7.101	Site Section
	1.508			7.102	Site Section
	1.509 Material Options			7.102	Site Section
	1.520	Precedents		7.103	Site Section
	1.521	Precedents		11107	Cito Cootion

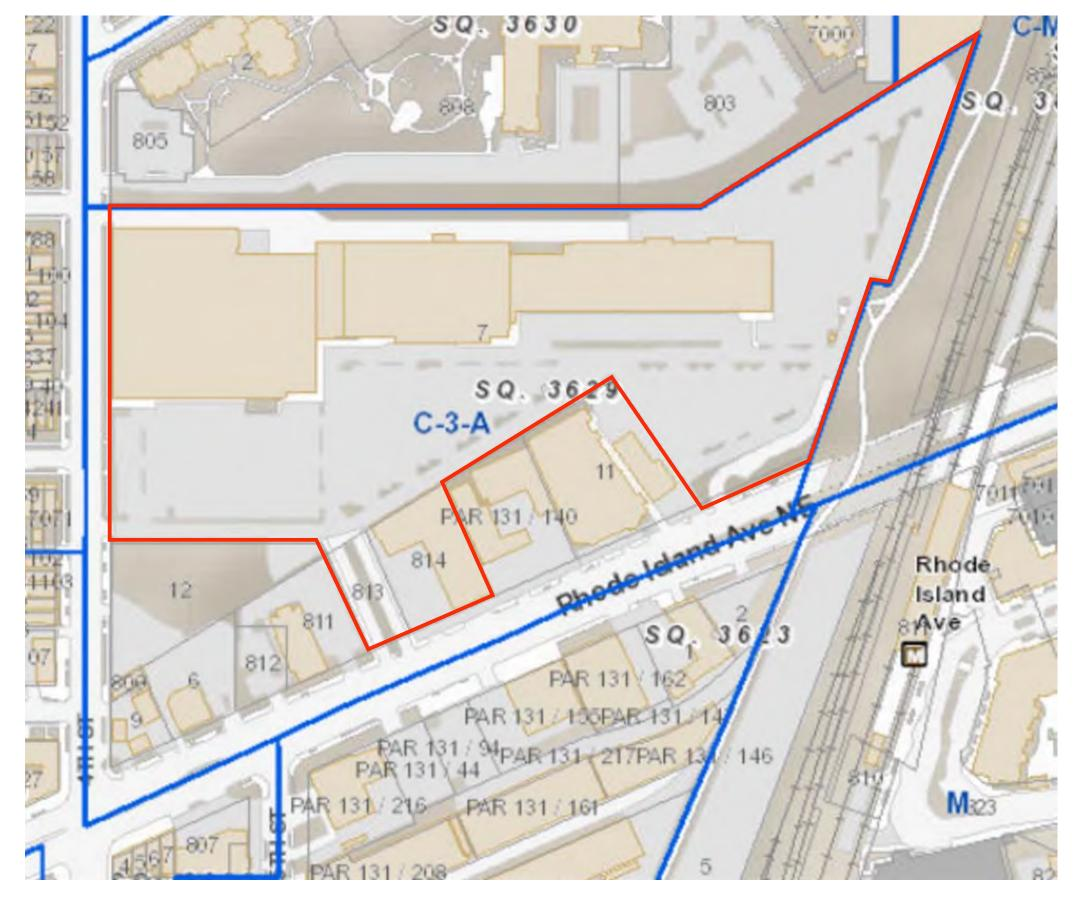
C-1 General Notes
C-2 Existing Conditions
C-3 Stage 1 Overall Site Plan
C-4 Stage 1 Site Plan (1 of 2)
C-5 Stage 1 Site Plan (2 of 2)
C-6 Stage 1 Overall Grading Plan
C-7 Stage 1 Overall Utility Plan C-8 Overall Lot Area C-9 Blocks Area C-10 Stage 2 Site Plan
C-11 Stage 2 Grading Plan
C-12 Stage 2 Utility Plan
C-13 Stage 2 Erosion and Sediment Control Plan

New Sheet
Updated Sheet





Sheet Index





680 Rhode Island Ave. |

Washington, DC

September 28, 2015

0.02

SK+I

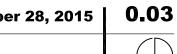


680 Rhode Island Ave. | Washington, DC

Surveyor's Plat

September 28, 2015

SK+I





680 Rhode Island Ave. | Washington, DC

September 28, 2015

SK+I

SITE PLAN 1:150



0.04



A. The Vantage Residences



B. Metro Stairs



C. Site from Metro Stairs



D. Rhode Island Avenue Row Apartments



E. 4th and Rhode Island



F. Metro Bridge

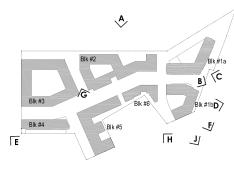




H. Greater Mt. Calvary Holy Church



J. Silos on Rhode Island Ave.



KEY PLAN

680 Rhode Island Ave. |

Washington, DC

September 28, 2015

0.05





A. Metro



B. Metro Bridge



C. Metro



D. Retaining wall



E. Retaining wall



F. Retaining wall



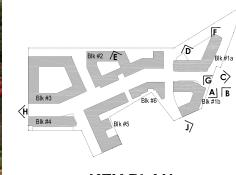
G. Retail $MRP \mid REALTY$



H. Adjacent Neighborhood



J. Rhode Island Ave. Underpass



KEY PLAN

680 Rhode Island Ave. |

Washington, DC

September 28, 2015

0.06



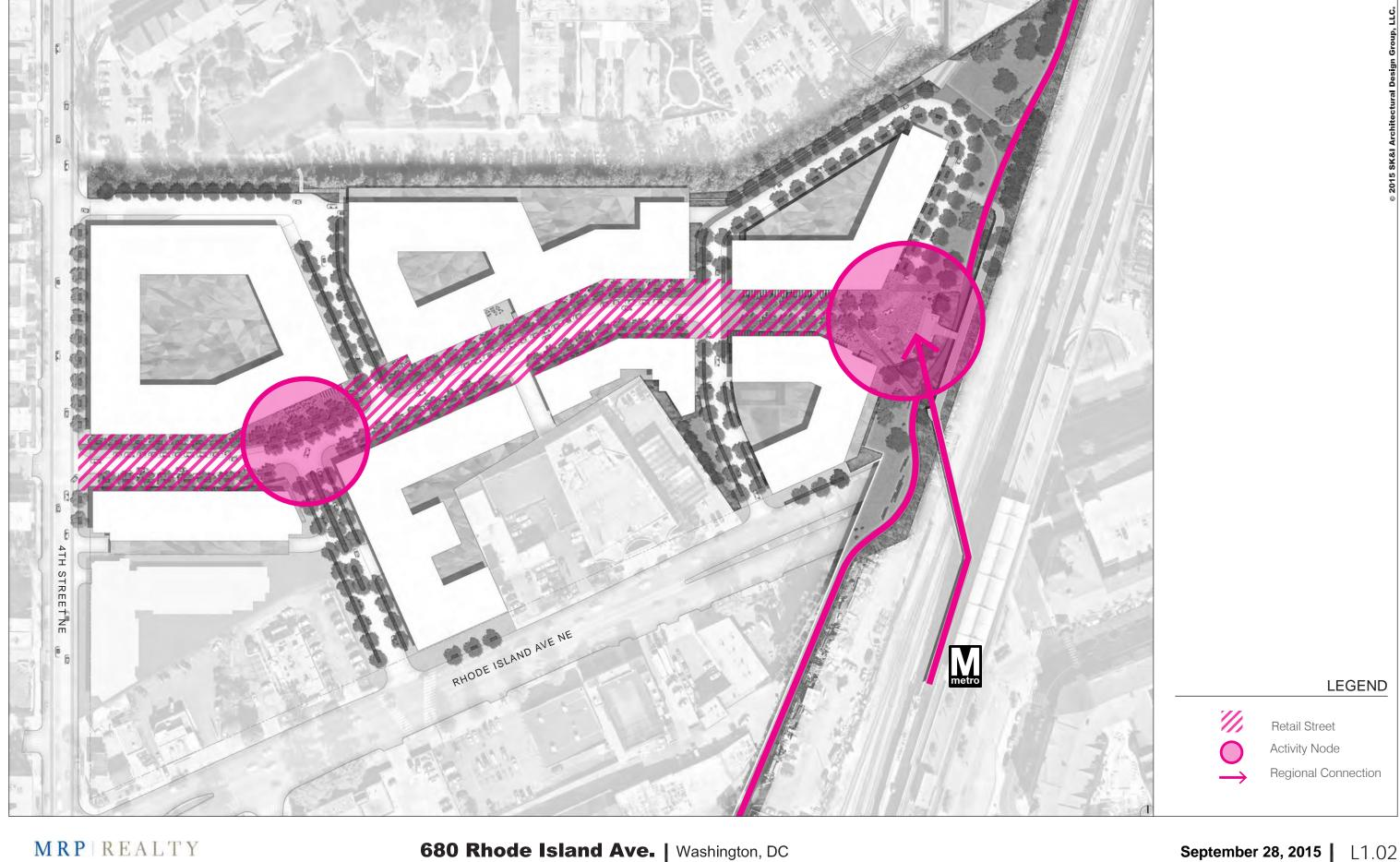


680 Rhode Island Ave. | Washington, DC

September 28, 2015

ILLUSTRATIVE SITE PLAN






September 28, 2015

L1.02

OCULUS

PUBLIC FRAMEWORK DIAGRAM





SK+ OCULUS

VEHICULAR CIRCULATION

VEHICULAR CIRCULATION