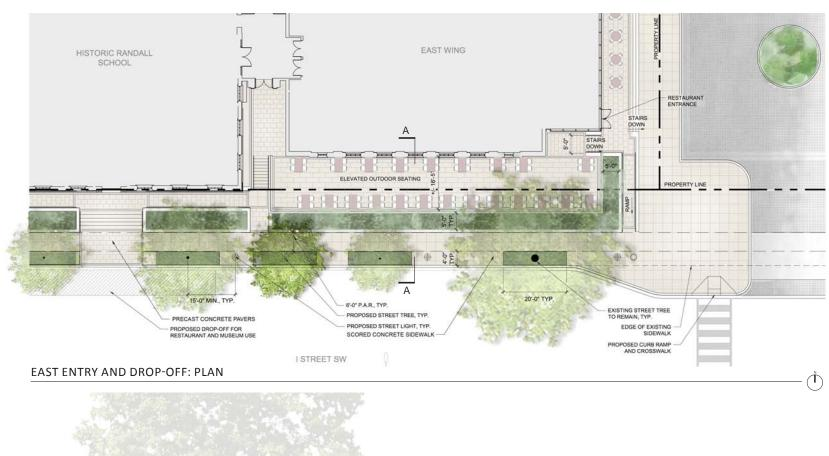
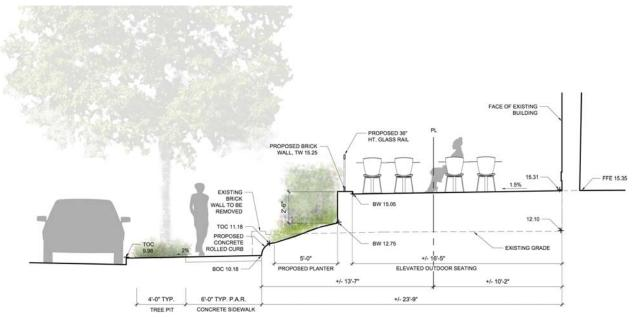


PROPOSED AERIAL VIEW

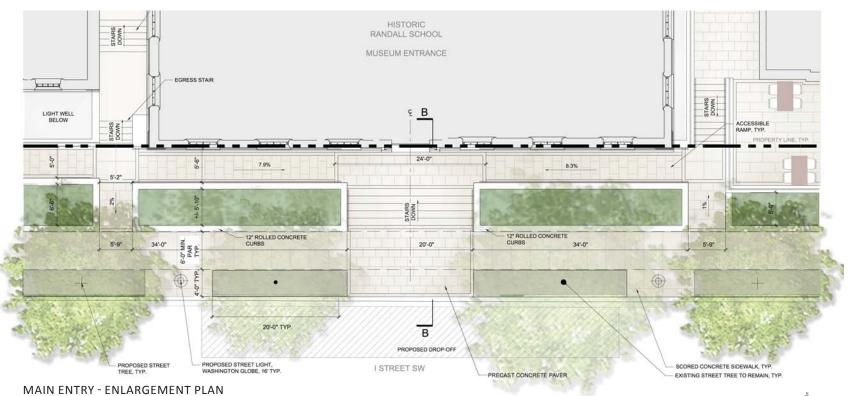


SITE PLAN

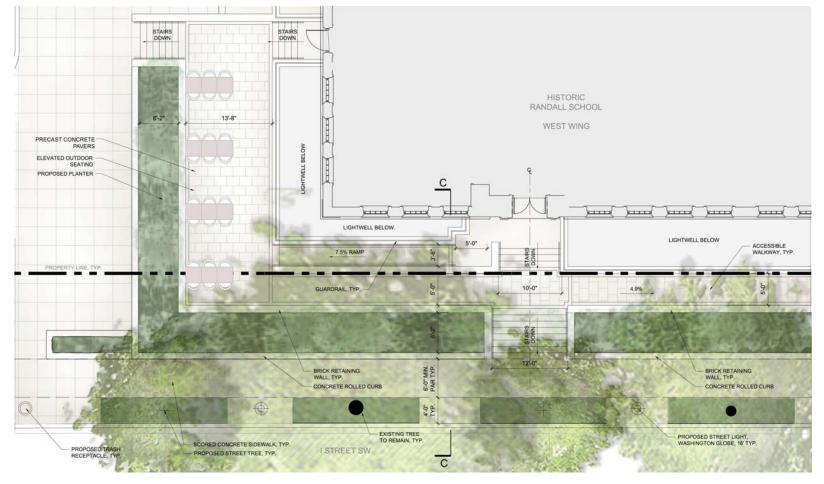




EAST ENTRY AND DROP-OFF: SECTION A-A

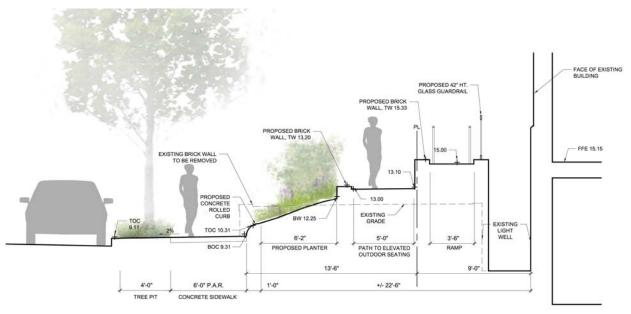


MAIN ENTRY: SECTION B-B




WEST WING - ENLARGEMENT PLAN

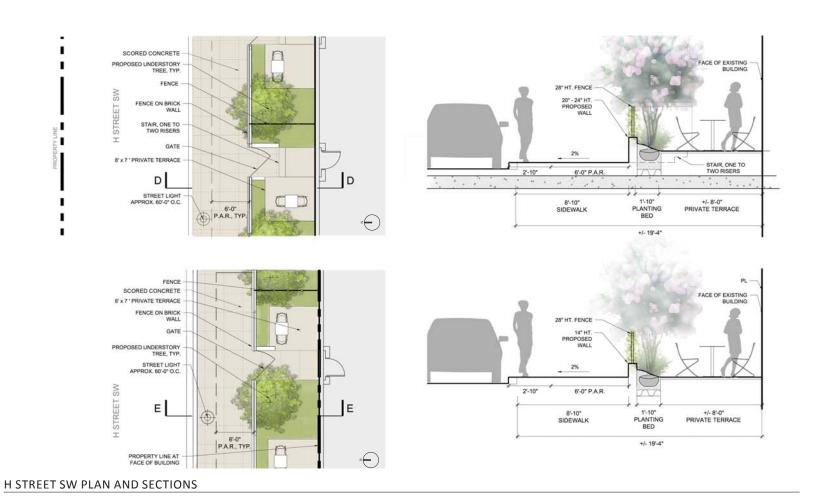


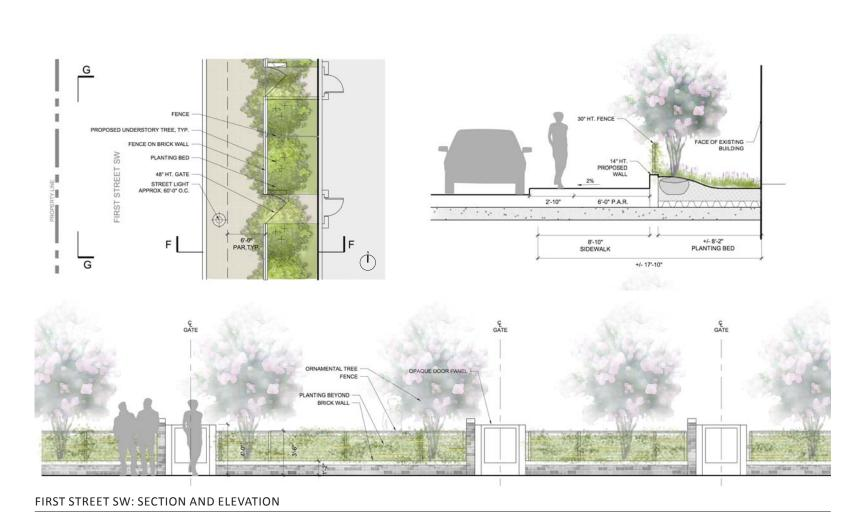


WEST WING - SECTION C-C



I STREET SW: REPRESENTATIVE PLANT PALETTE








FIRST STREET SW: REPRESENTATIVE PLANT PALETTE

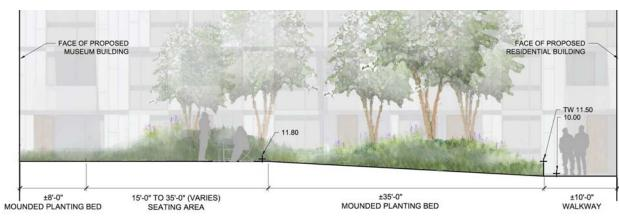


H STREET SW: REPRESENTATIVE PLANT PALETTE

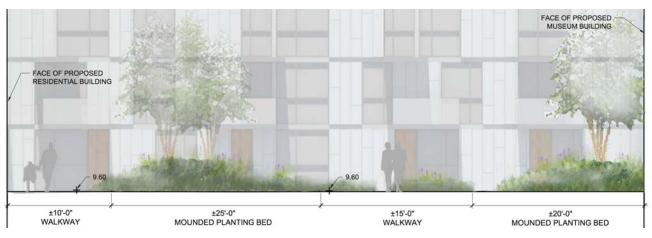


COURTYARD: REPRESENTATIVE PLANT PALETTE





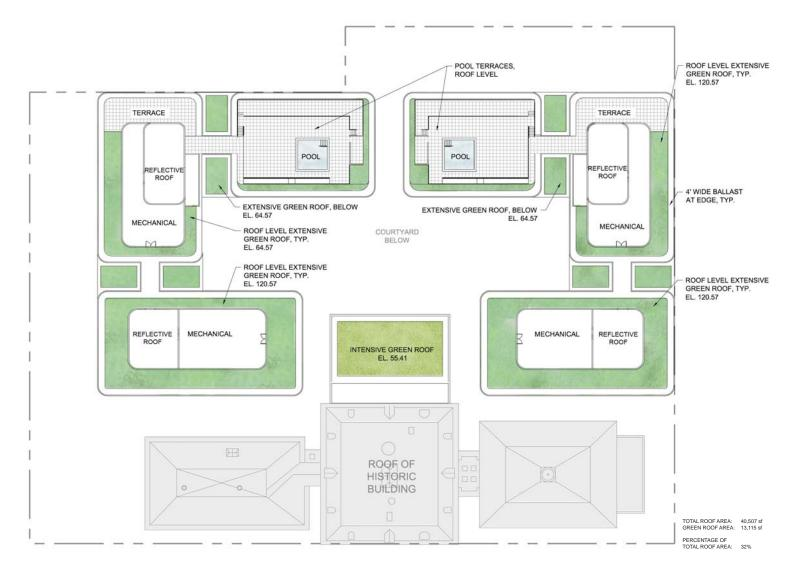
COURTYARD ELEVATION A-A




COURTYARD ELEVATION B-B



SECURITY FENCE: REPRESENTATIVE PLAN, PERSPECTIVE AND ELEVATION



ROOF PLAN



GREEN ROOF: REPRESENTATIVE PLANT PALETTE

