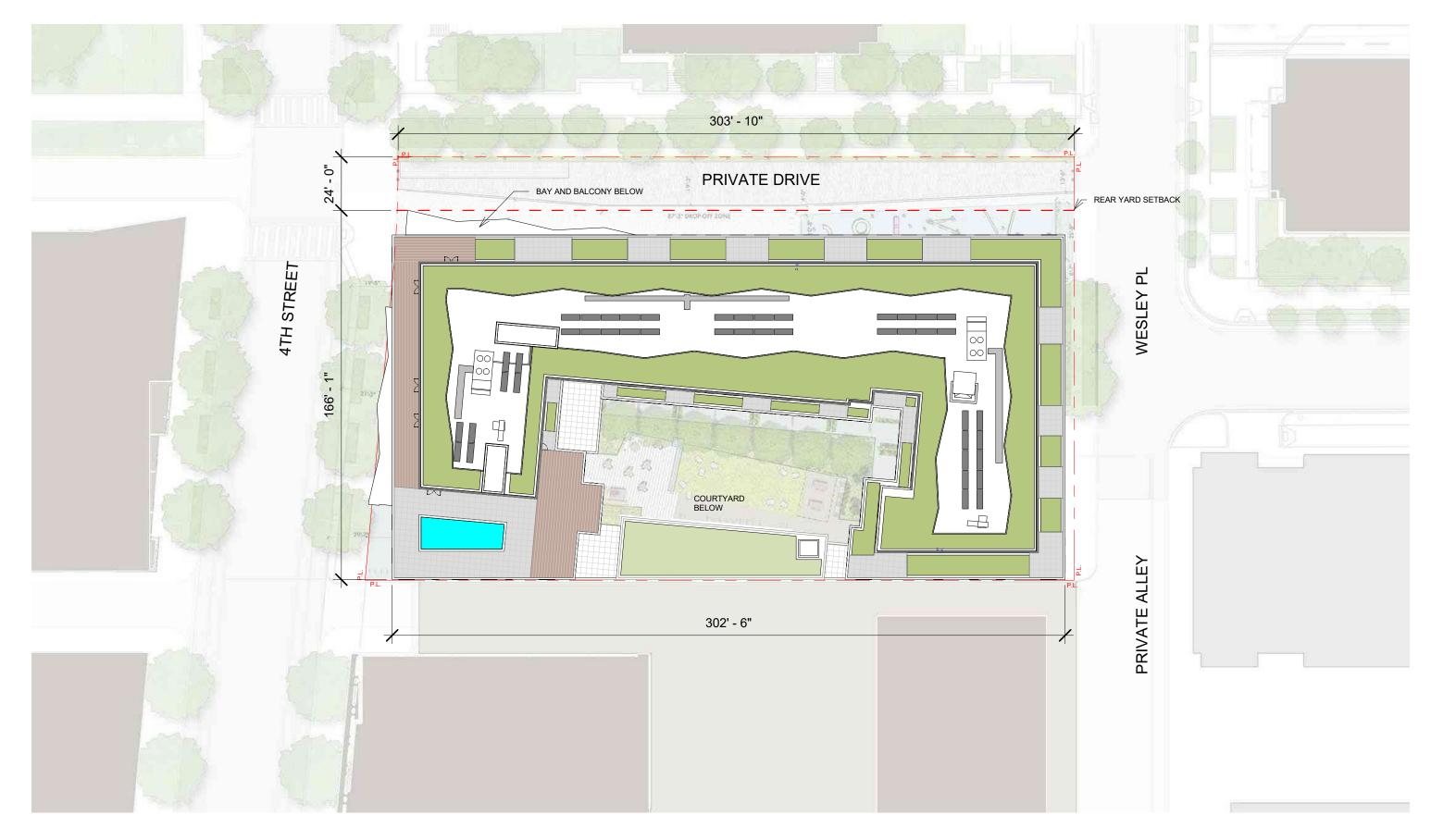


ZONING COMMISSION WATERFRONT STATION II SECOND STAGE PUD APPLICATION 19 CASE NO.02-38J EXHIBIT NO.22G2

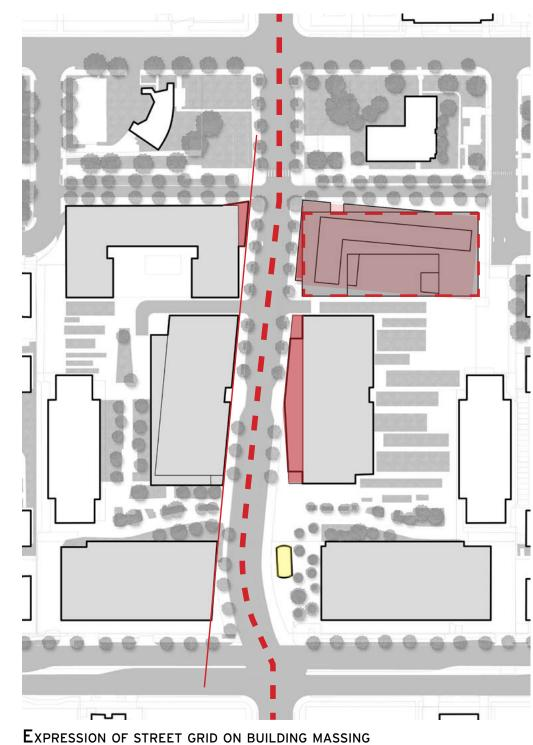
# PAGE LEFT INTENTIONALLY BLANK

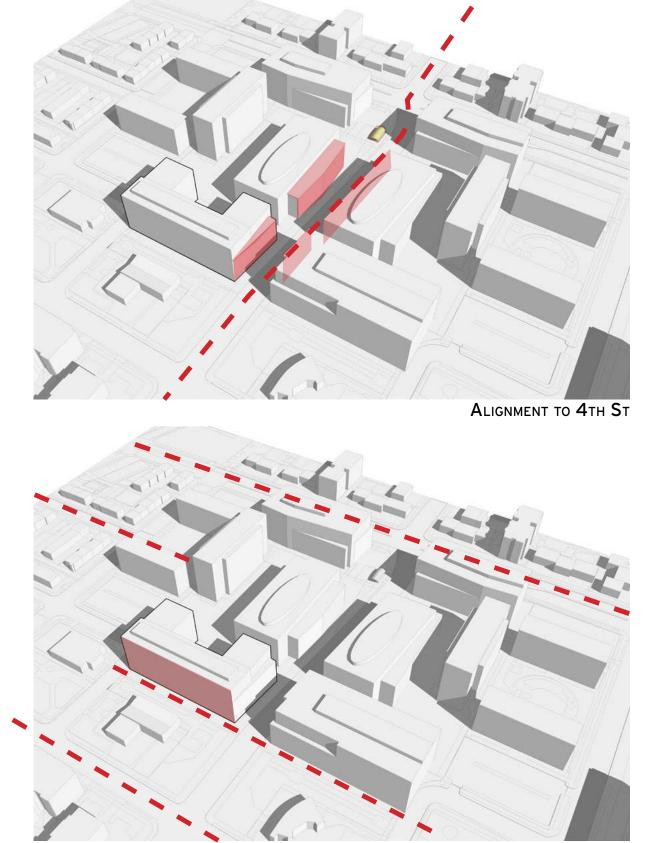




#### **Illustrative Site Plan**

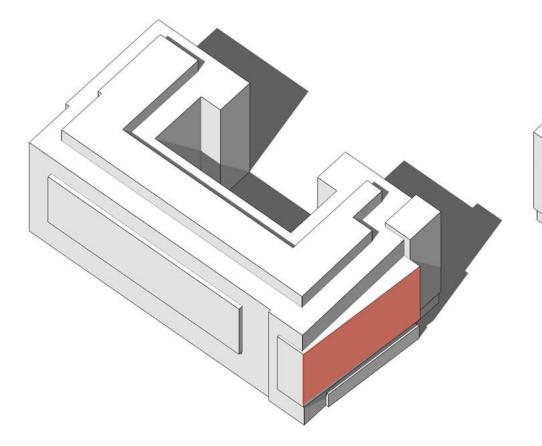
#### Concept Diagrams

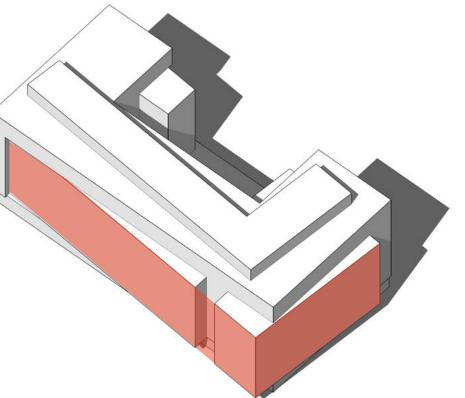




ALIGNMENT TO WASHINGTON DC GRID

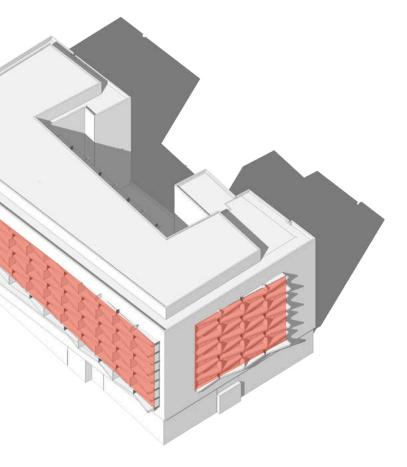






SHIFT TO ALIGN FACADE WITH 4TH STREET

**INTRODUCTION OF 4TH STREET ALIGNMENT IN BUILDING MASS** 



#### **ARTICULATION OF 4TH STREET MASSING IN BUILDING FACADE**

#### Street View on 4th St. SW looking North







#### Street View from The Eliot on 4th

#### Street View From Pedestrian Path looking East







#### Aerial looking South East

### Playground Detail Aerial







#### **Courtyard Aerial**

## Building in Context | 4th St. SW looking South





### Building in Context | 4th St. SW looking North

