
## DISTRICT OF COLUMBIA GOVERNMENT OFFICE OF THE SURVEYOR

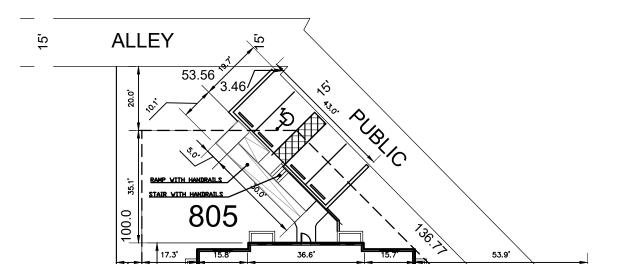
Washington, D.C., May 6, 2020	I hereby certify that on this plat on which the Office of the Surveyor has drawn the dimensions of this lot, I
	have accurately and completely depicted and labeled the following:
	1) all existing buildings and improvements - including parking spaces, covered porches, decks and
Plat for Building Permit of: SQUARE 5256 LOT 805	retaining walls over four feet above grade, and any existing face-on-line or party wall labeled as such, well
	as projections and improvements in public space - with complete and accurate dimensions;
Carles direct - 20 fact	2) all proposed demolition or raze of existing buildings duly labeled as such; all proposed buildings and
Scale: 1 inch = 30 feet	improvements - including parking spaces, covered porches, decks and retaining walls over four feet above grade, any existing face-on-line or party wall labeled as such, as well as projections and improvements in
	public space and the improvements used to satisfy pervious surface or green area ratio requirements - with
Recorded in Book A & T Page 3790 - U	complete and accurate dimensions, in conformity with the plans submitted with building permit
	application; and
Receipt No. 20-04287 Drawn by: A.S.	3) any existing chimney or vent on an adjacent property that is located within 10 feet of this lot.
	I also hereby certify that:
	1) my depiction on this plat, as detailed above, is accurate and complete as of the date of my signature
Furnished to: SHAHNUR BOSTAN	hereon;
	2) there is no elevation change exceeding ten feet measured between lot lines; or if so, this elevation
	change is depicted on a site plan submitted with the plans for this permit application;
	3) I have/have not (circle one) filed a subdivision application with the Office of the Surveyor;
	4) I have/have not (circle one) filed a division of lots application with the Office of Tax & Revenue; and
	5) if there are changes to the lot and its boundaries as shown on this plat, or to the proposed construction and plans as shown on this plat, that I shall obtain an updated plat from the Office of the Surveyor on
	which I will depict all existing and proposed construction and which I will then submit to the Office of the
	Zoning Administrator for review and approval prior to permit issuance.
"I hereby certify that the dimensions and configuration of the lot(s)	Plats issued by the Office of the Surveyor will be valid for a period of two years from the date of issuance.
hereon depicted are consistent with the records of the Office of the Surveyor unless otherwise noted, but may not reflect actual field	I acknowledge that any inaccuracy or errors in my depiction on this plat will subject any permit or

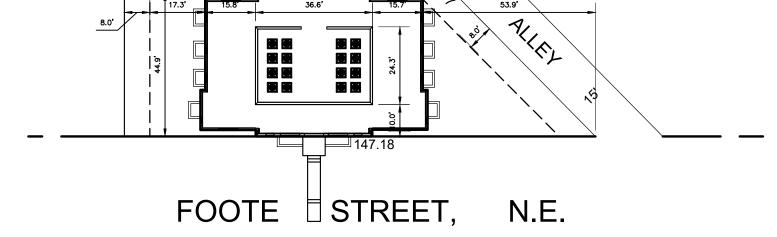
Surveyor unless otherwise noted, but may not reflect actual field measurements. The dimensions and configuration of A&T lots are provided by the Office of Tax and Revenue and may not necessarily agree with the deed description(s)."

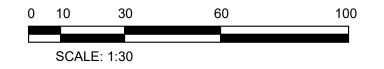
Surveyor, D.C.

If a registered design professional, provide license number <u>PE908893</u> and include stamp below.









Board of Zoning Adjustment District of Columbia CASE NO.20320 EXHIBIT NO.2

SR-20-04287(2020) \* E-MAIL