3401 WATER STREET NW 01.15.2020

Location

3401 Water Street NW, Lot 413, Square 1183

Zoning: MU-13

20,320 SF Site Area

Required/ Permited

4.0 = 81,280 SF

Building Height

60 FT

12 FT

1 /

M. Penthouse Height 18'-6"

Penthouse Height 12 FT

Lot Occupancy 75% = 15,240 SF Max

Side Yard

FAR Allowed

Not Req'd. If provided 8ft Min.

Rear Yard

4 in / foot of height MIN. 15' Court

Green Area Ratio

0.3 = 6,096 SF

Parking

1 / 3 Units Above 4 = 0.33* 50 Units= 17 Spaces

Bike Parking

Long term **Short Term**

Loading Over 50 units = 1 Space

Delivery Over 50 units = 1 Space

1 / 3 Units

20 Units

= 0.33* 54 Units= 18 Spaces

= 0.05* 54 Units= 3 Spaces

21 Spaces

Loading = 1 Space Delivery = 1 Space

Provided

Building Height

Lot Occupancy

Rear Yard

Side Yard

Court

Parking

Bike Parking

Green Area Ratio

FAR

Unit Count

Levels			Total
2nd	3 Units x	1FLOORS =	3
3rd-6th	11 Units x	4FLOORS =	44
7th	6 Units x	1FLOORS =	6
PH	1 Units x	1FLOORS =	1

FAR Water Street

 $6,485 \text{ SF } \times 1 \text{ FLOORS} = 6,485 \text{ SF}$ 16,583 SF x 1 FLOORS = 16,583 SF 2nd Floor M.P. 12,312 SF x 4 FLOORS = 49,248 SF 3nd-6th

7th Floor $8,964 \text{ SF } \times 1 \text{ FLOORS} = 8,964 \text{ SF}$ PH .4 (FAR Max) SF x 1 FLOORS =0

8

INDEX

TOTAL

3401 WATER STREET NW

SF

81,280 SF

DRAWING INDEX

INDEX	
VICINITY MAP	
SITE PICTURES	
PLAT	
PROPOSED SITE PLAN	
PROPOSED PLAN- P1 WATER STREET NW	
PROPOSED PLAN- SECOND FLOOR- CANAL MA	AIN ENTRANCE
PROPOSED PLAN- 3RD - 6TH FLOOR	
PROPOSED PLAN-7TH FLOOR	
PROPOSED PLAN- ROOF PLAN	
PROPOSED UPPER ROOF PLAN	
SOUTH AND EAST ELEVATIONS	
NORTH AND WEST ELEVATIONS	

Total

2

3

8

10

11

12

13

14

15

16

17

4.0 = 81,280 SF

87% = 17,579 SF

61% = 12,312 SF

0.3 = 6,096 SF

42 Spaces

Long term= 18 Spaces

Short Term= 3 Spaces

Not provided

60 FT

12 FT

8 FT

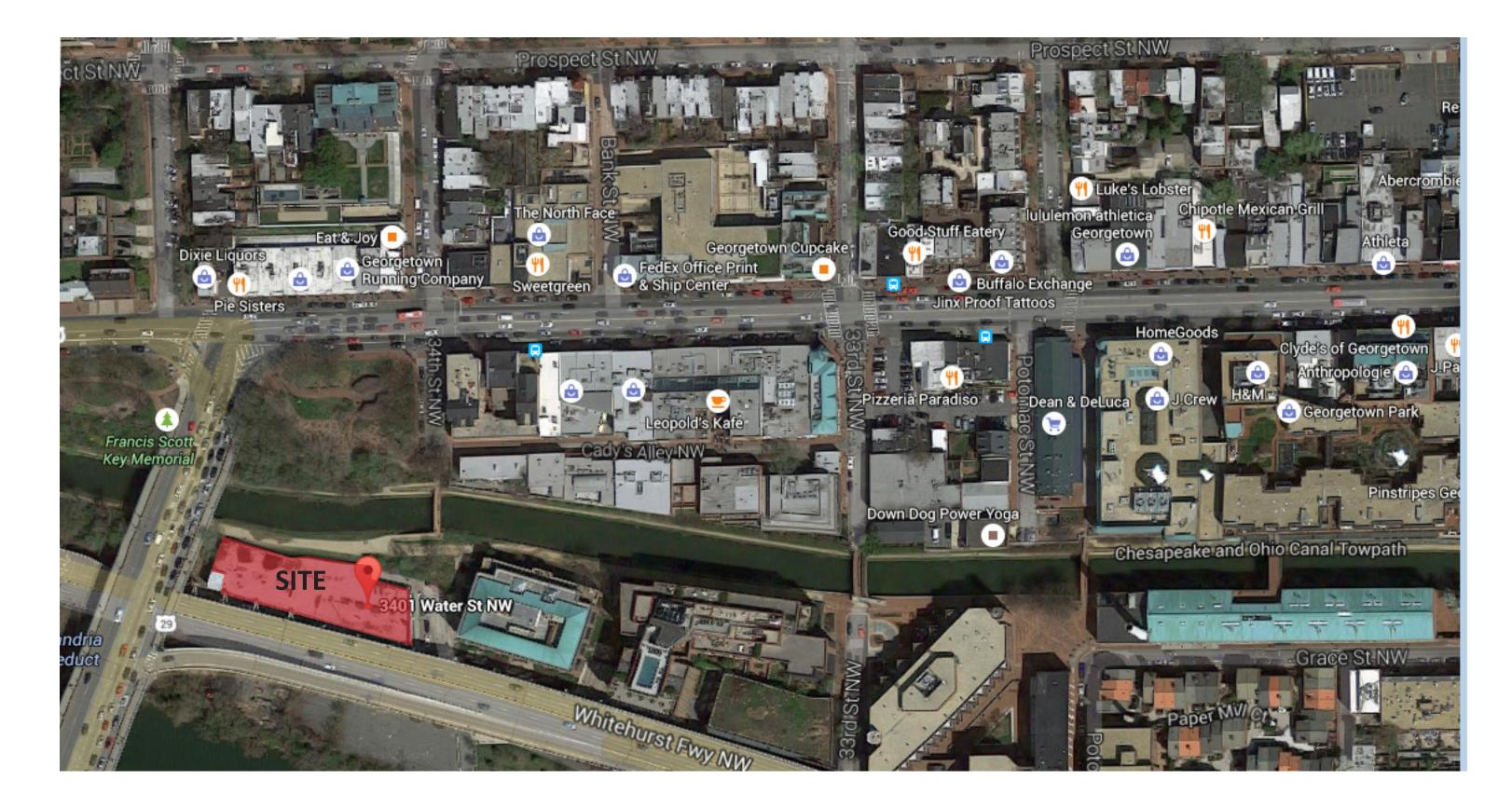
Penthouse Height 12 FT

Existing

New

M. Penthouse Height 16-8"

01.15.2020








BZA SUBMISSION


01.15.2020



SITE PICTURE 1



SITE PICTURE 2



SITE PICTURE 4




SITE PICTURE 3







SITE PICTURE 1



SITE PICTURE 2



SITE PICTURE 4



SITE PICTURE 3





SITE PICTURE 1



SITE PICTURE 2




SITE PICTURE 4



SITE PICTURE 3





SITE PICTURE 1



SITE PICTURE 2



SITE PICTURE 3



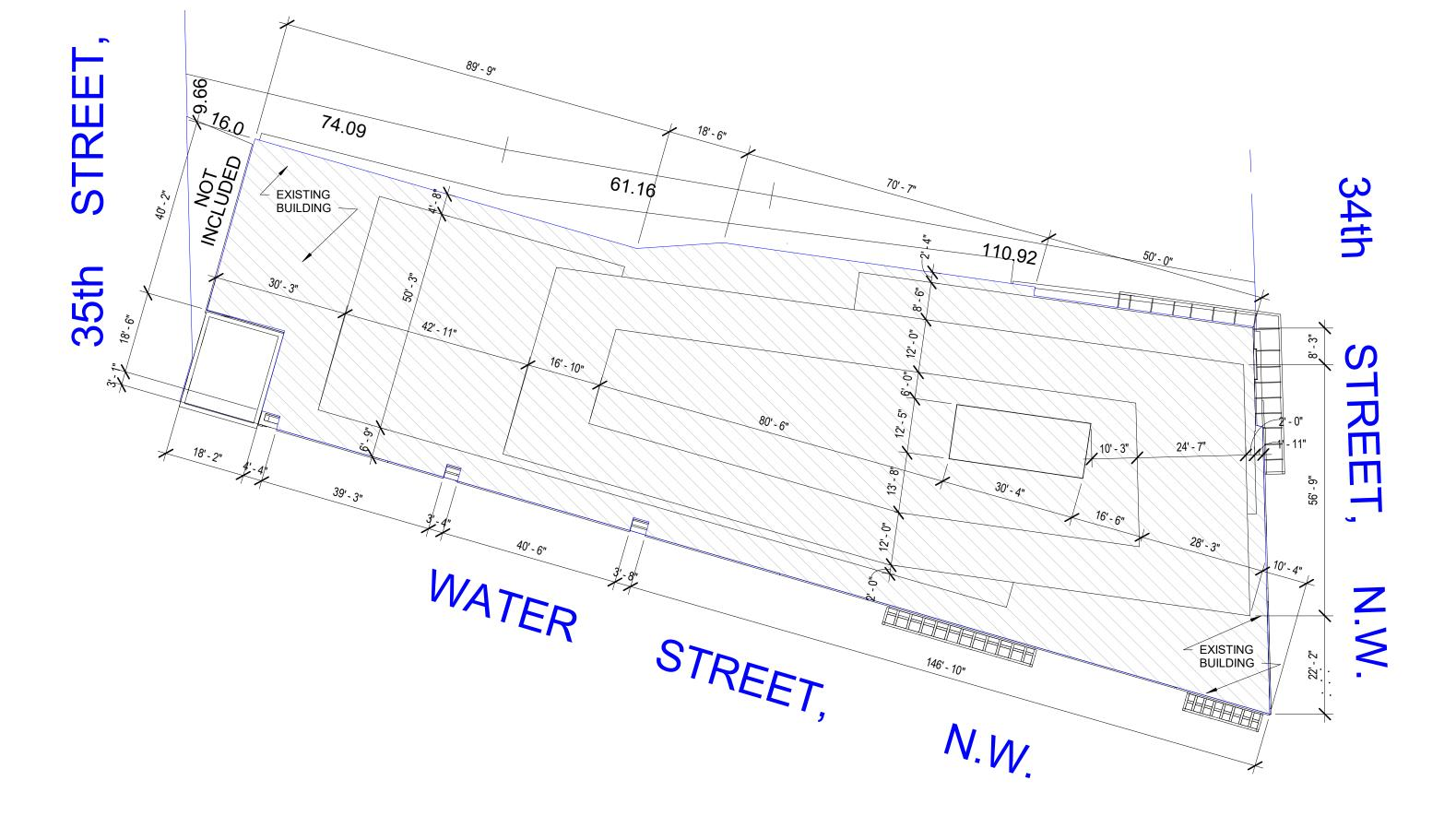
SITE PICTURE 5



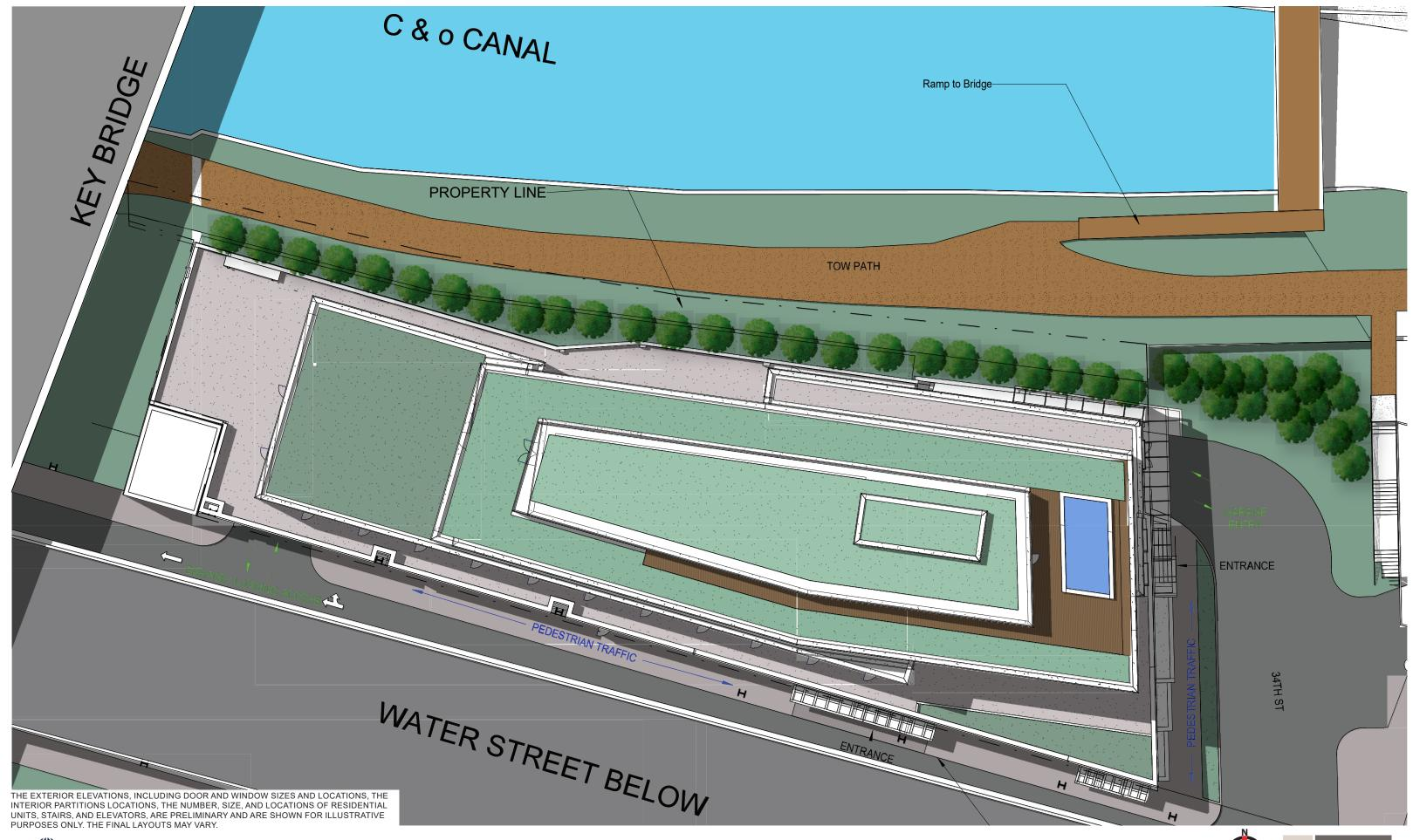
SITE PICTURE 4













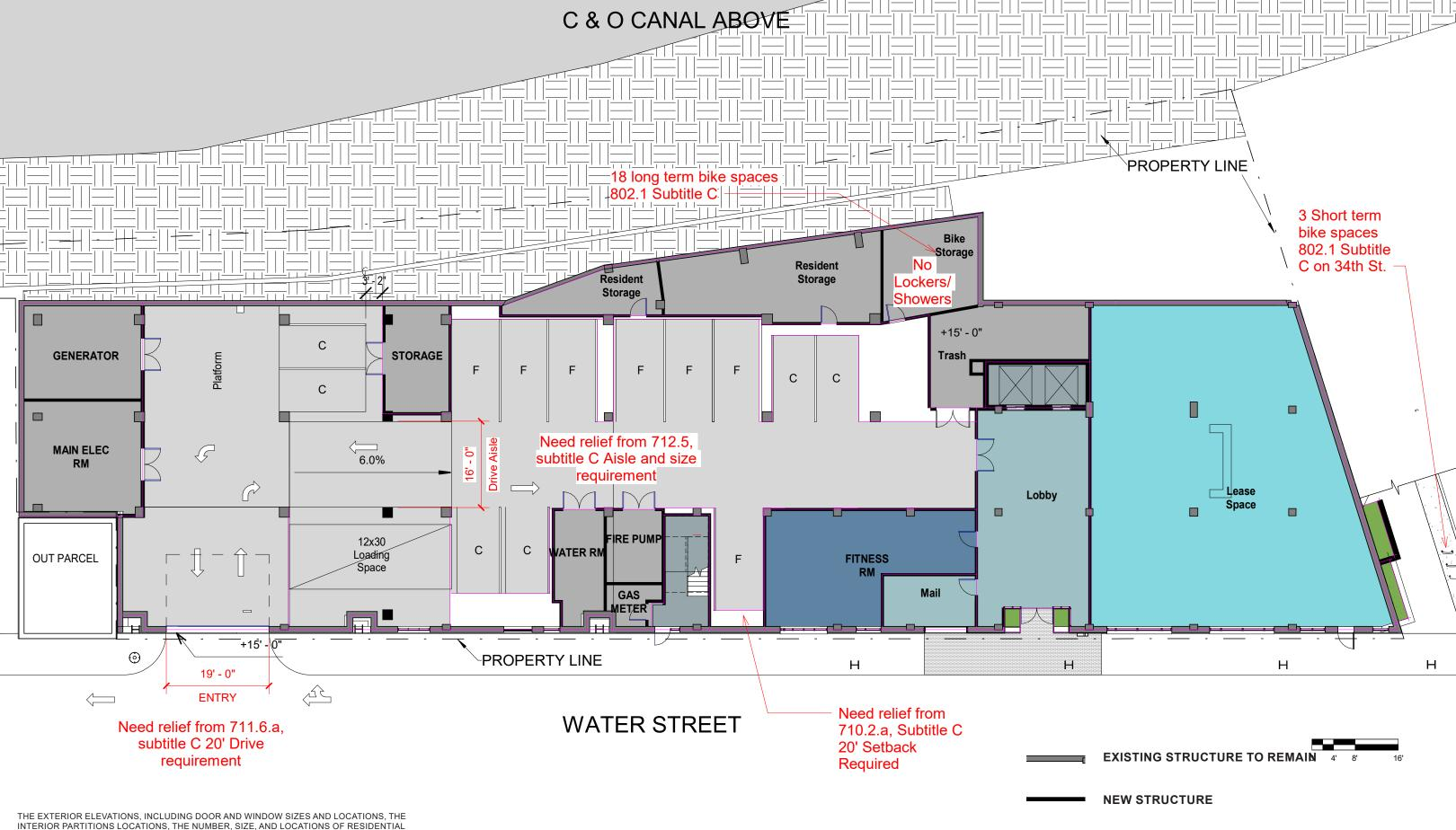


BBGM

scale: 20'-0"=1"

BZA SUBMISSION

01.15.2020



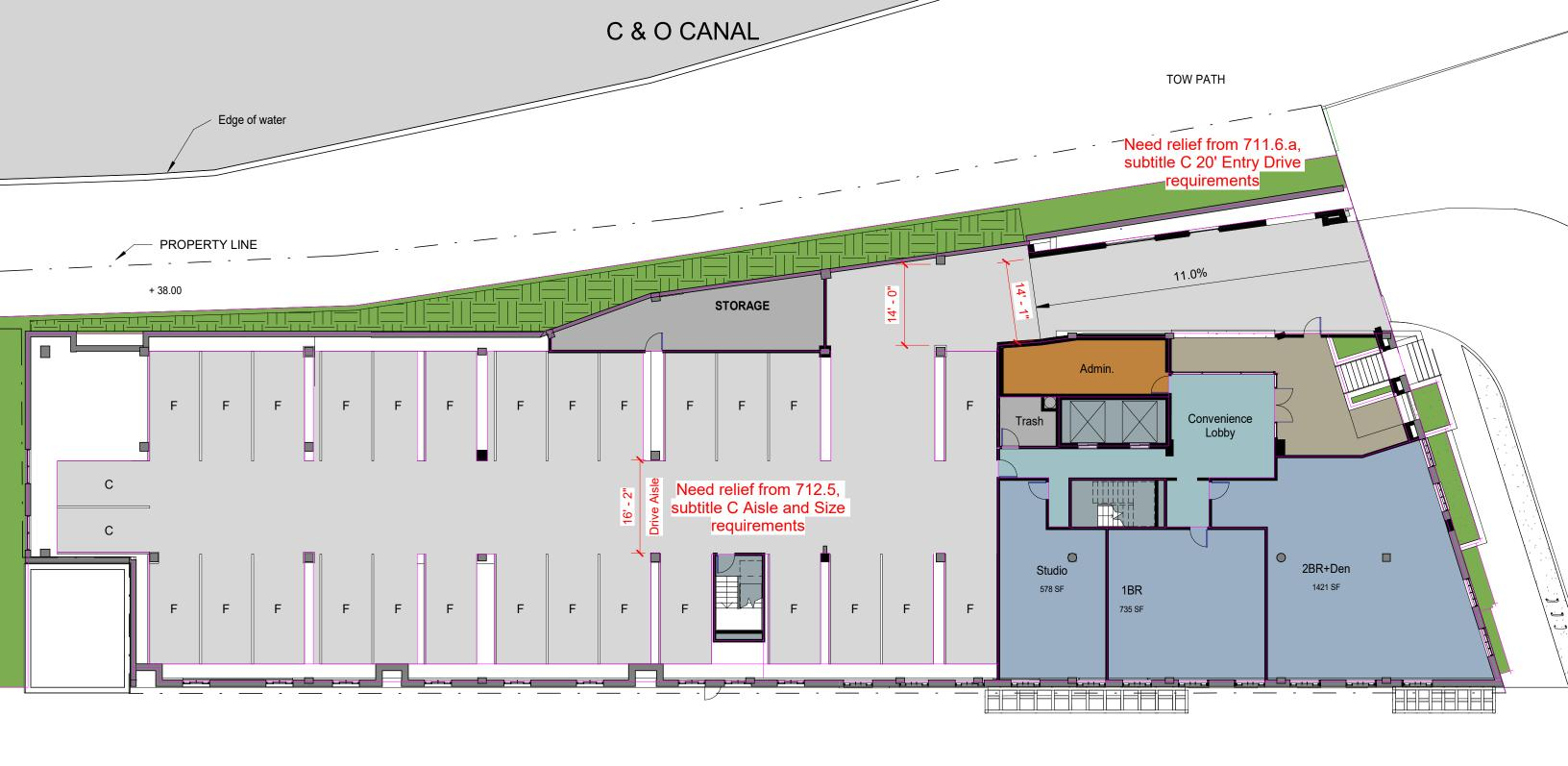
UNITS, STAIRS, AND ELEVATORS, ARE PRELIMINARY AND ARE SHOWN FOR ILLUSTRATIVE PURPOSES ONLY. THE FINAL LAYOUTS MAY VARY.





SCALE: 1'-0"=1/16"

BZA SUBMISSION



WATER STREET BELOW

EXISTING STRUCTURE TO REMAIN



NEW STRUCTURE



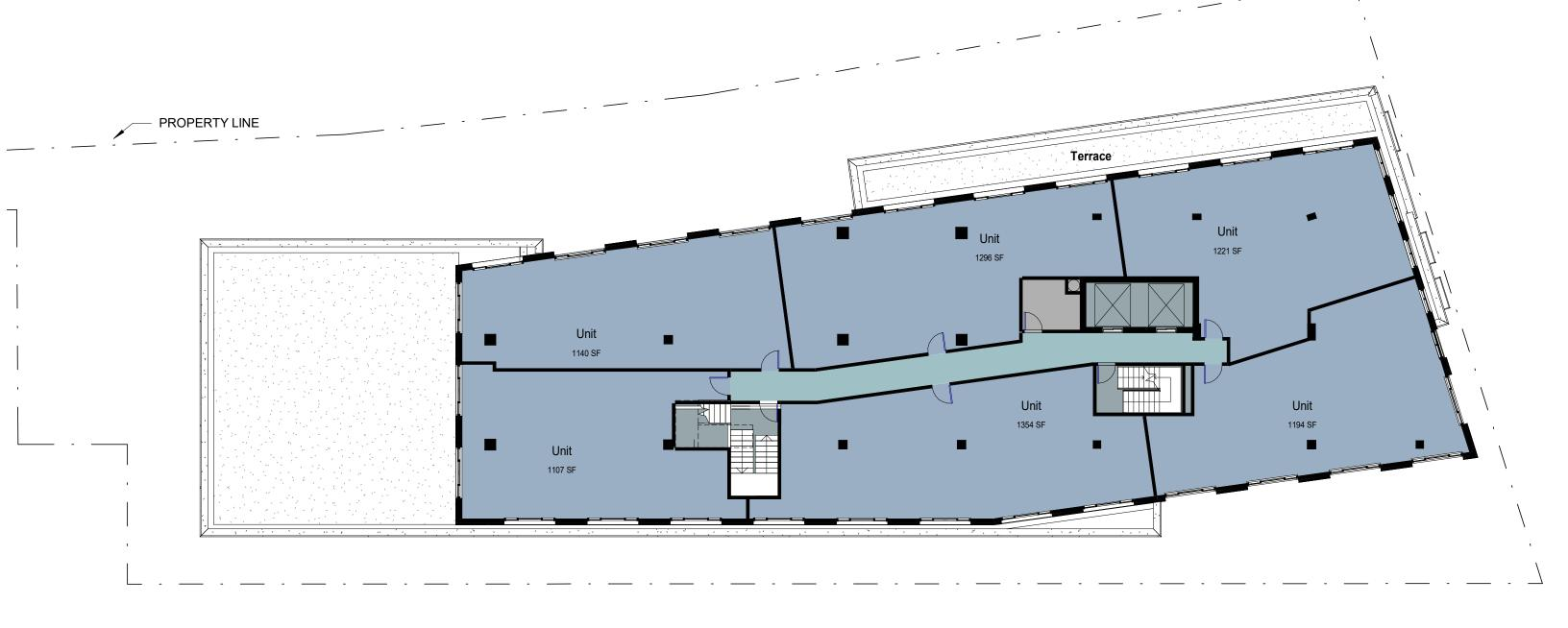








C & O CANAL BELOW



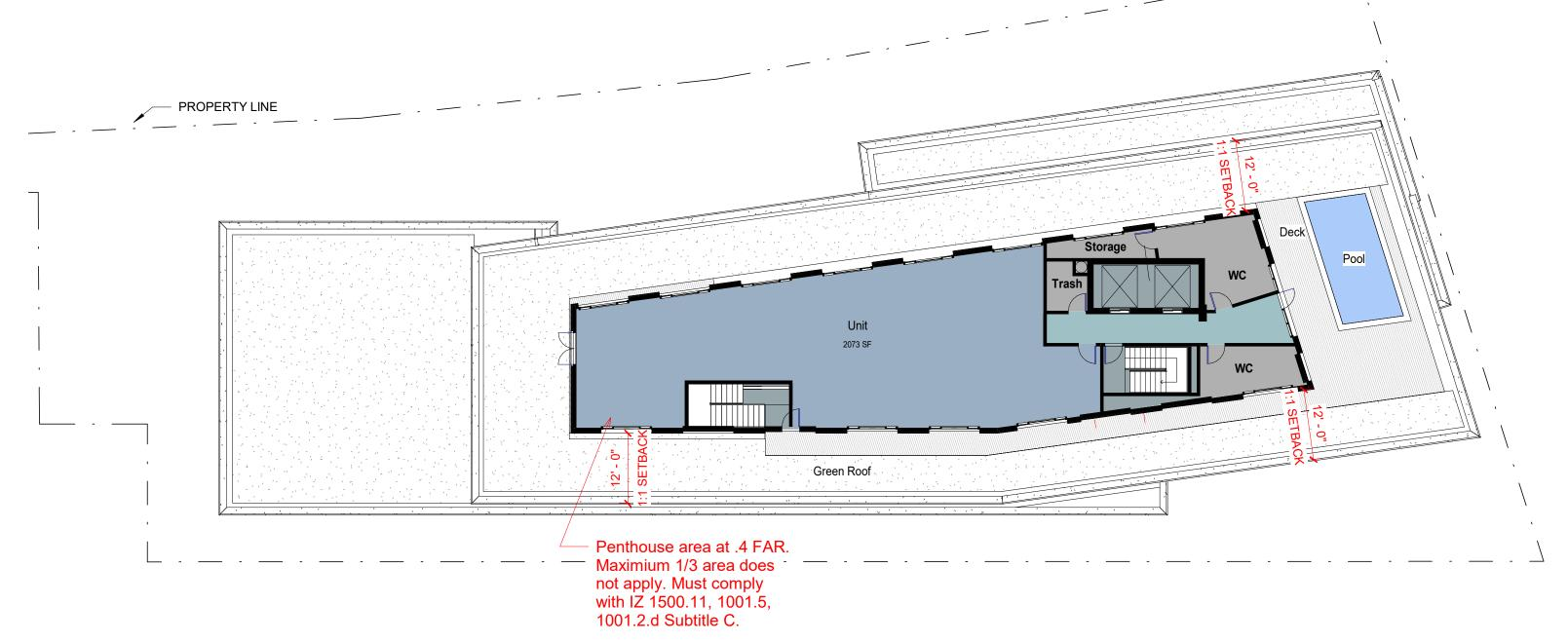
WATER STREET BELOW







C & O CANAL BELOW

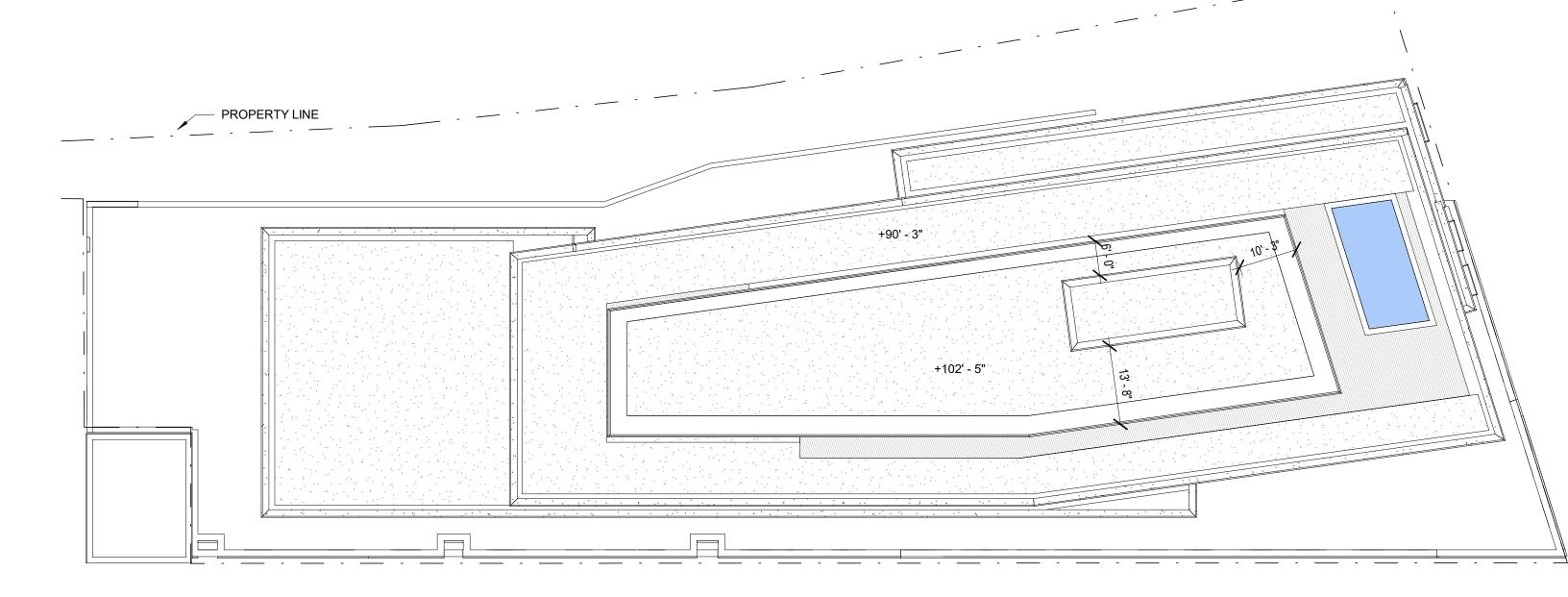


WATER STREET BELOW











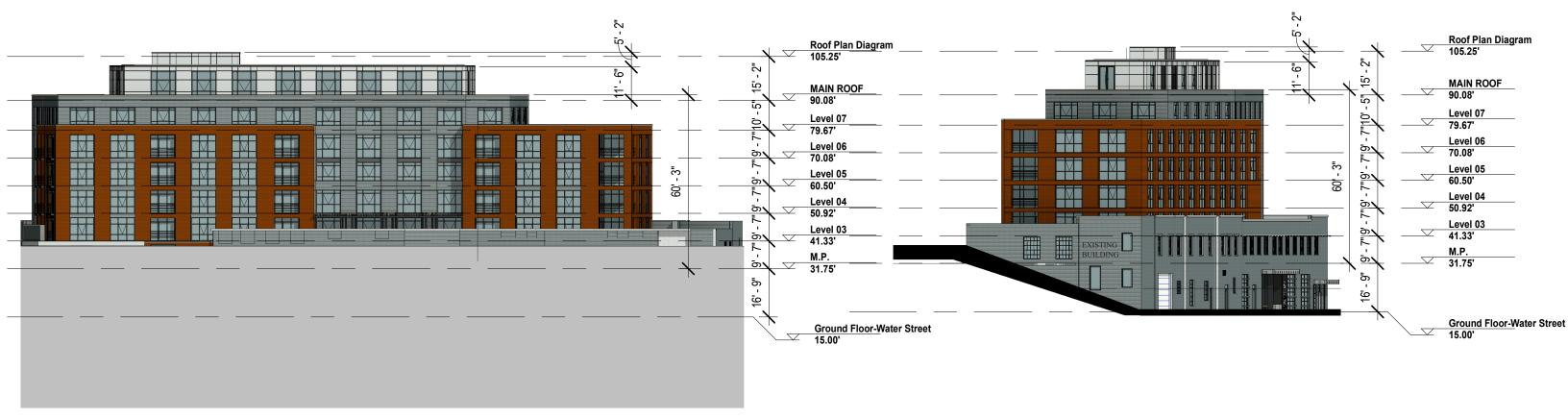


BZA SUBMISSION



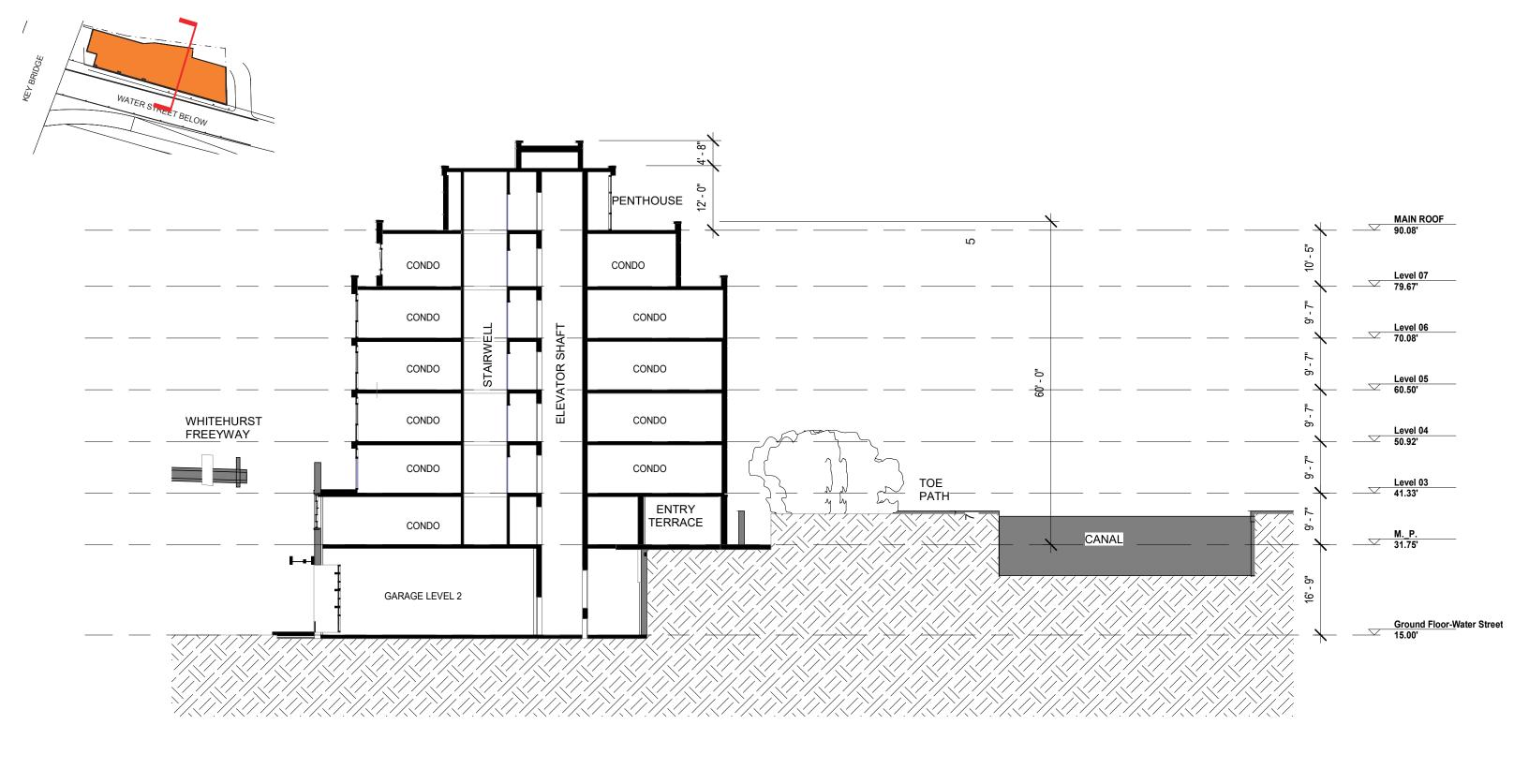












EXISTING STRUCTURE TO REMAIN



NEW STRUCTURE



