





SITE FROM SIDE ALLEY WAY

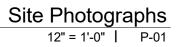


FRONT VIEW

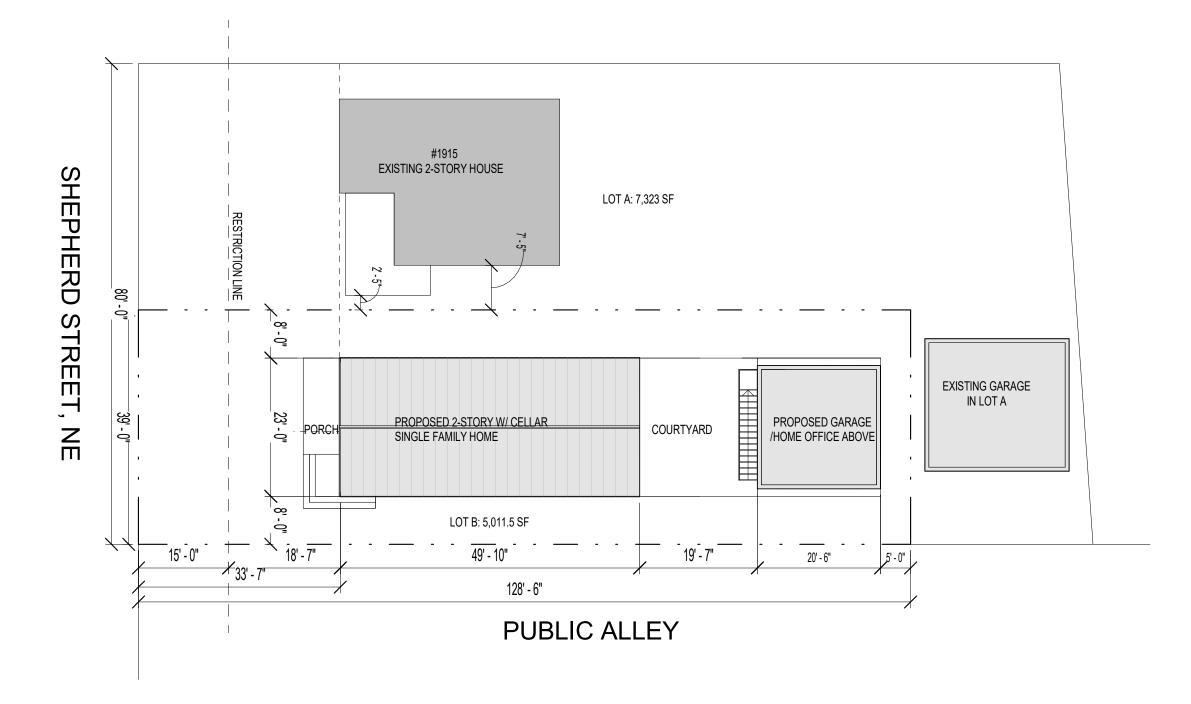
SIDE VIEW

1915 Shepherd Street NE









11 Jan 2020 |

1/12/2021 5:42:37 PM



529 SF

529 SF

500 SF +/-

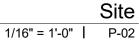
GARAGE GROSS:

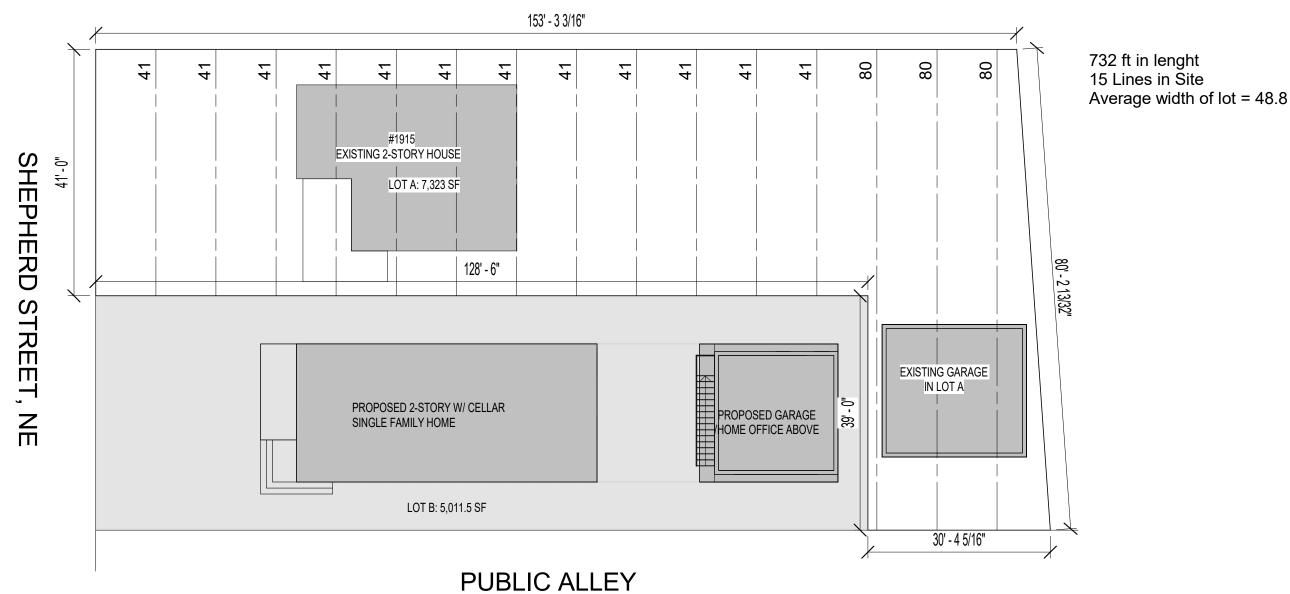
STUDIO ABOVE GARAGE GROSS:

 \bigcirc

STUDIO ABOVE GARAGE NET:





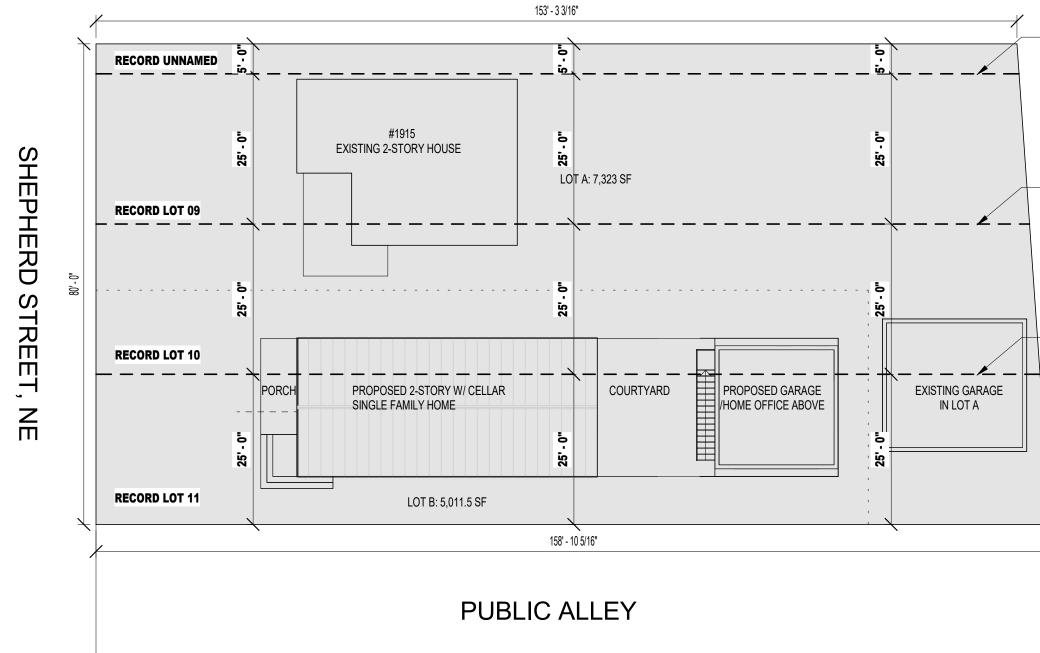


Average Width of Lot Calculation Diagram

11 Jan 2020

1/12/2021 5:42:37 PM





Site Plan of Baist's Map Record Lots

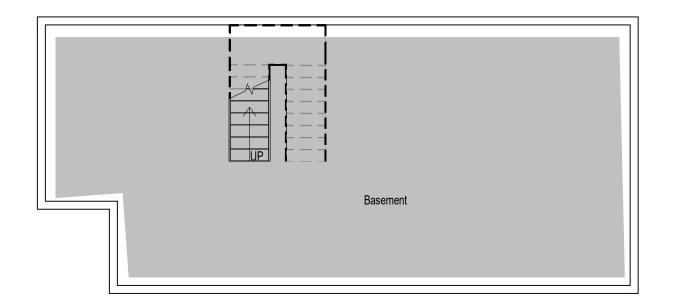
1/12/2021 5:42:38 PM

 RECORD LOT DIVISION

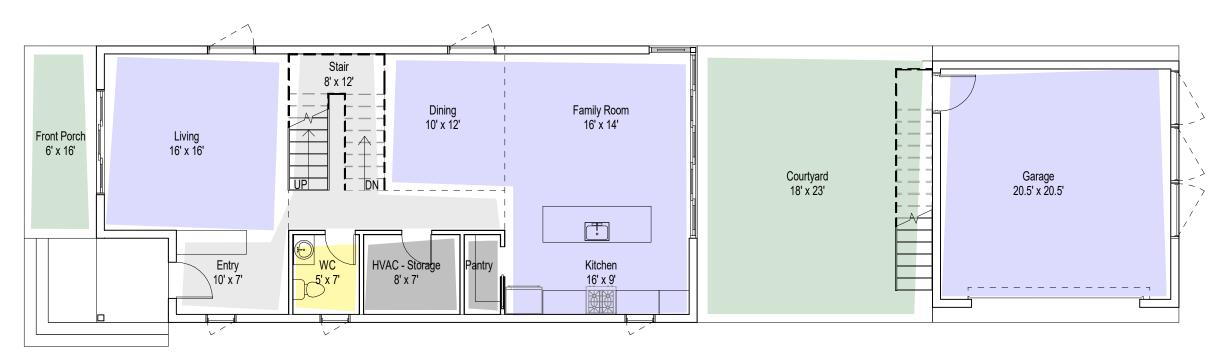
 RECORD LOT DIVISION

RECORD LOT





Basement



First Floor

1915 Shepherd Street NE

11 Jan 2020 |

1/12/2021 5:42:38 PM

Basement and First Floor Plan

LIVE

OUTDOOR LIVE

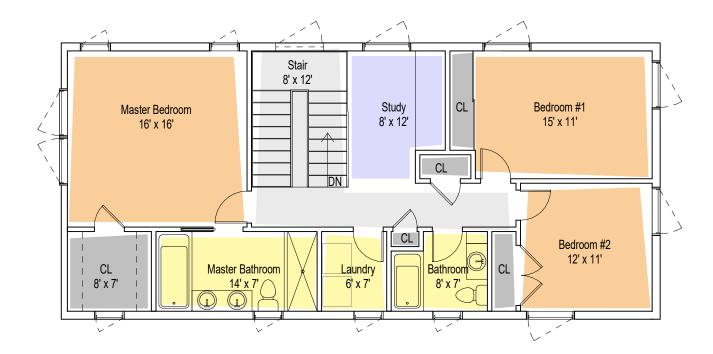
SLEEP

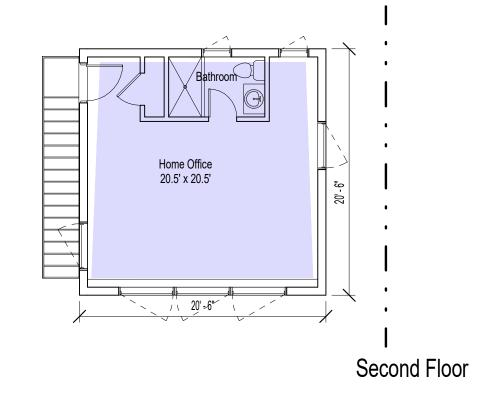
- BATHE/LAUNDRY
- CIRCULATION

STORE









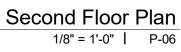
11 Jan 2020 |

1/12/2021 5:42:38 PM

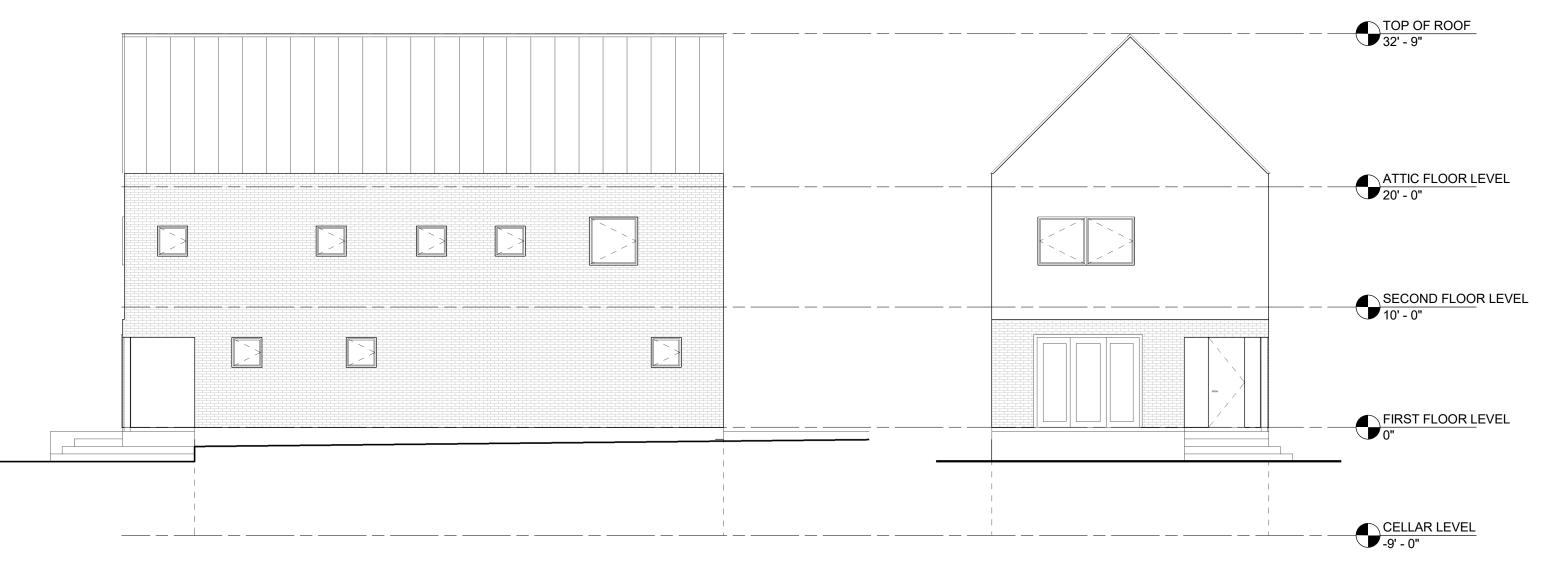
LIVE
OUTDOOR LIVE
SLEEP
BATHE/LAUNDRY
CIRCULATION
STORE

 \bigcirc









Elevation - West

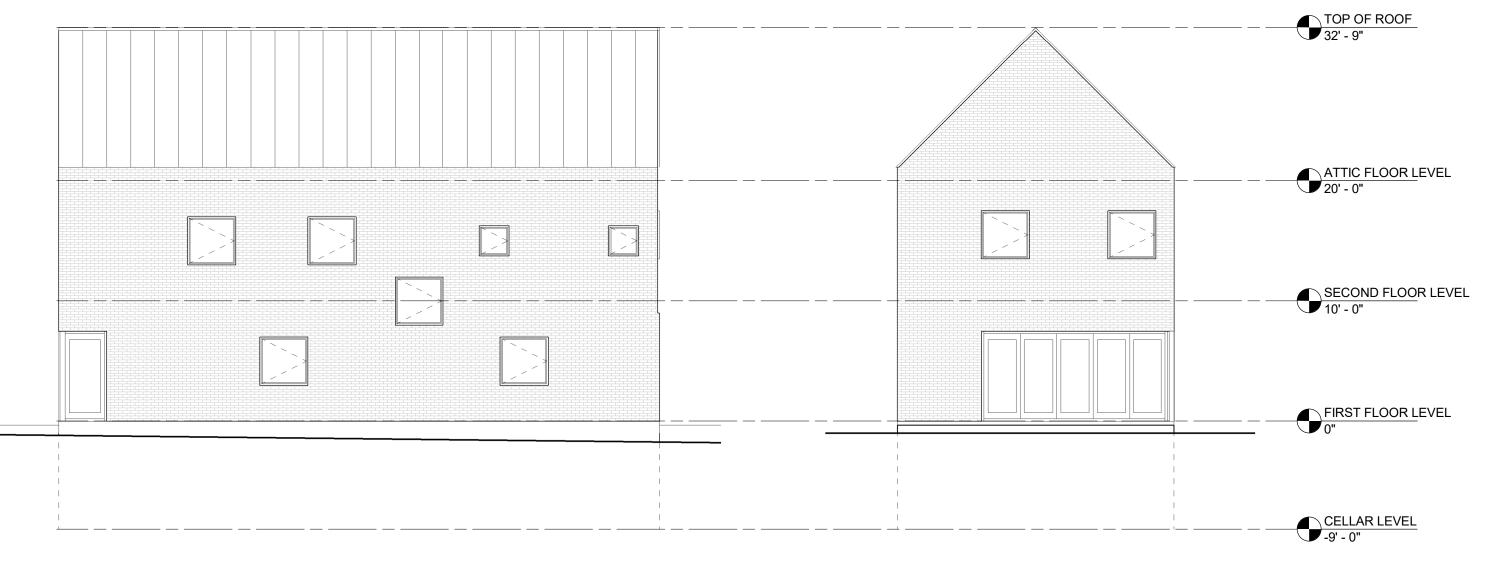
1915 Shepherd Street NE

11 Jan 2020

1/12/2021 5:42:39 PM

Elevation - North





Elevation - East

1915 Shepherd Street NE

11 Jan 2020

1/12/2021 5:42:39 PM

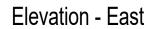
Elevation - South





Elevation - West

Elevation - North



Elevation - South

1915 Shepherd Street NE

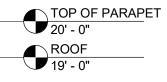
11 Jan 2020 |

1/12/2021 5:42:40 PM



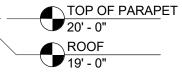












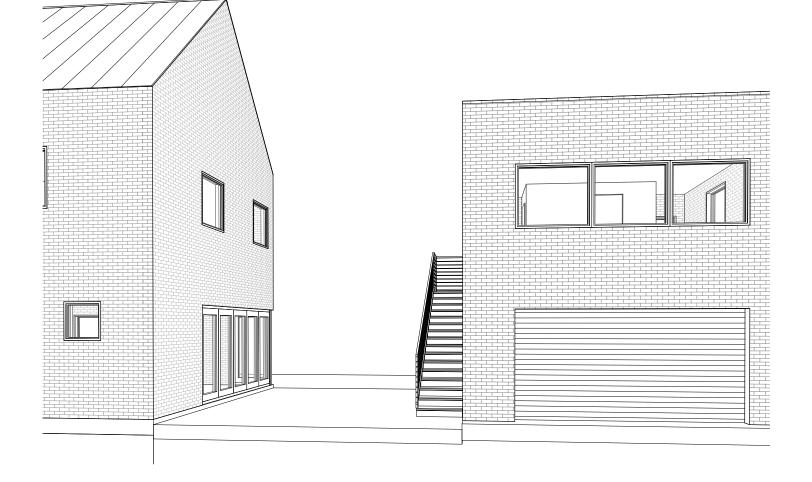


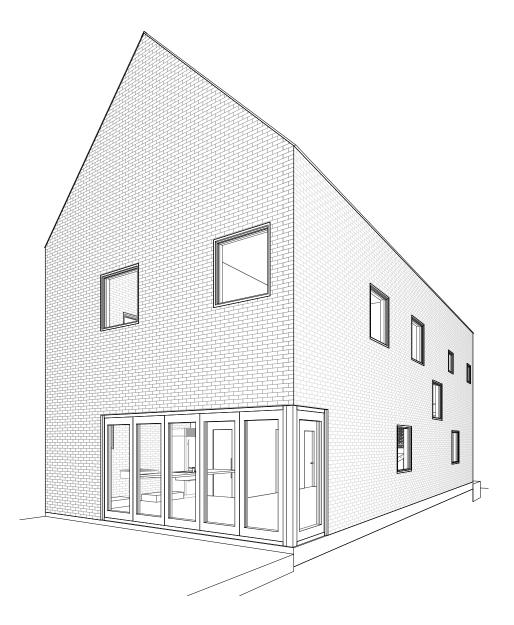
Rear

11/20/2020 4:18:14 PM









Courtyard

1915 Shepherd Street NE

11/20/2020 4:18:14 PM

Rear





1/12/2021 5:42:41 PM

View from Shepard Street

Rendering

| P-12







11 Jan 2020 |

1/18/2021 3:12:19 PM

Adjusted Street View with Height Comparison

