

# TAB A-2

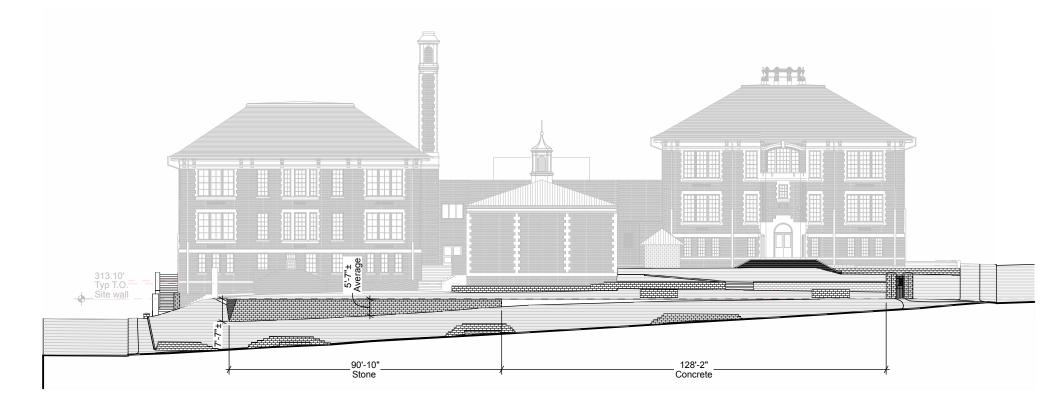




## **Proposed North Retaining Walls**

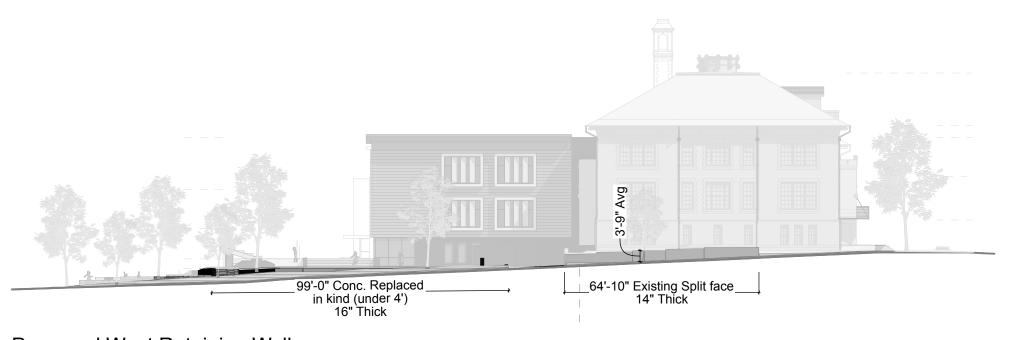
SCALE: 1/32" = 1'-0"





Existing North Elevation at Sidewalk

SCALE: 1/32" = 1'-0"





## **Proposed West Retaining Walls**

SCALE: 1/32" = 1'-0"





South Site Wall Elevation

SCALE: 1" = 30'

0 30' 60' SCALE: 1" = 30'

#### Recreational Roof Access

There are 2 recreational roof areas that contribute to the proposed playground area:

- Roof 1 Area above the Gymnasium
- Roof 2 Area above the Stage

The proposed access width provides more than the Building Code required egress width for both area, based on their size and occupancy. The roofs thereby meet the intent of the maintaining public access to all Public School recreational assets and do not diminish the assets of the community.

#### Summary of Roof 1 Access

The gym roof is provided with 35 linear feet of access total based on 23 linear feet width at the West Access (Stair and Barrier free), 6 linear feet width at the North Stair, and 6 linear feet width at the East Stair. This is in excess of the required egress width for the roof's occupancy under the D.C. Building Code.

4,129 sq.ft.  $\div$  5 sf/person = 826 person occupancy 826 x 0.2 = 165.16" (13'-8" linear feet) required by the D.C. Building Code.

#### Summary of Roof 2 Access

The stage roof is provided with 12'-7" of access total based on 7'-10" linear feet of egress at the north and 4'-9" linear feet of egress stair at the east. This is in excess of the required egress width for the roof's occupancy under the D.C. Building

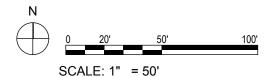
839 sq.ft.  $\div$  5 sf/person = 168 person occupancy 168 x 0.2 = 33.56" (2'-4" linear feet) required by the D.C. Building Code.

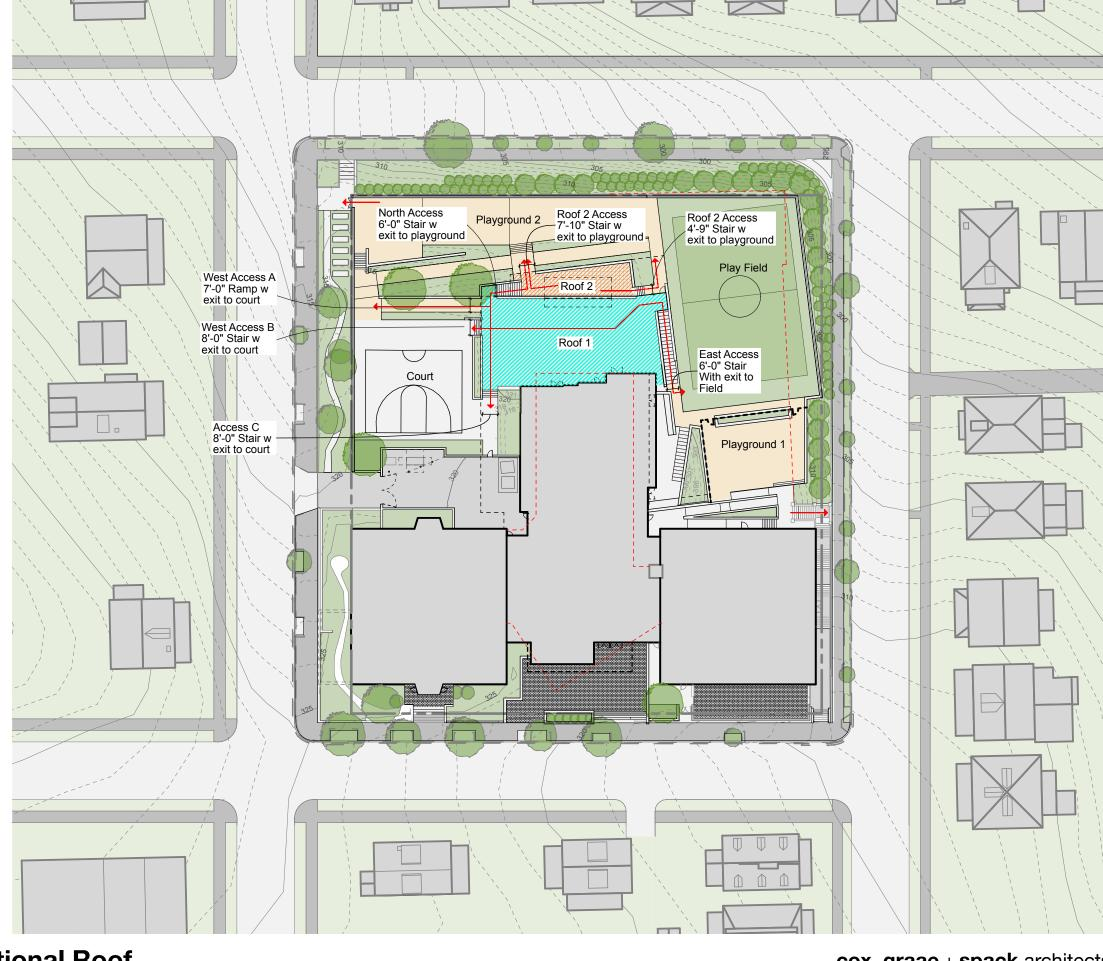


Recreational Roof 1



Recreational Roof 2





ANC - BZA Review Recreational Roof

cox graae + spack architects

**BZA.15** 





cox graae + spack architects

June 03, 2019

copyright © cox graae + spack architects 2019







ANC - BZA Review Macomb Street View

cox graae + spack architects

June 03, 2019

copyright © cox graae + spack architects 2019



BZA.19



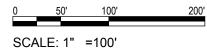


SCALE: 1" =100'



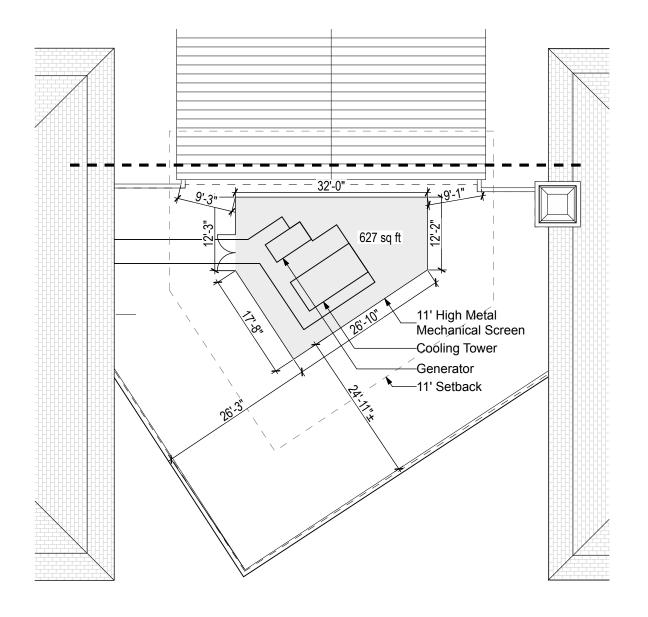
Proposed Porous Area

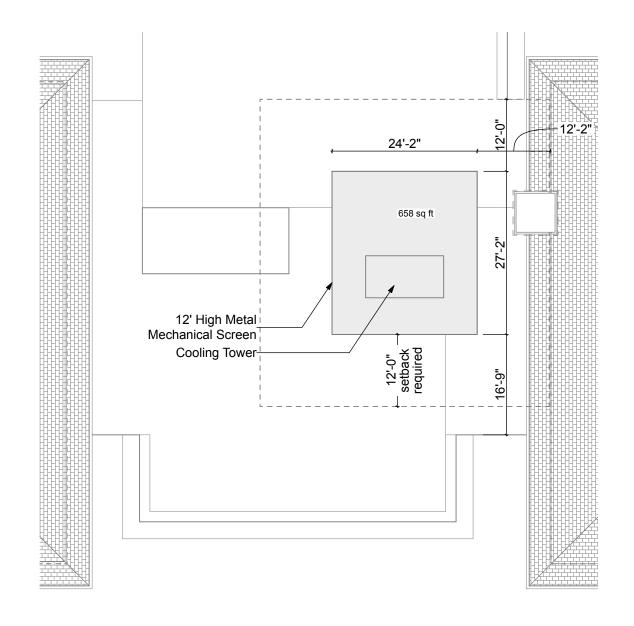
SCALE: 1" =100'



| Porous Area                             |          |   |        |
|---|----------|---|--------|
|   |          |   |        |
|   | Existing | Proposed                                |        |
| Turf                                    | 8795     | 7,733                                   |        |
| Area to Property line                   | 2840     | 639                                     |        |
|   | 110      | 496                                     |        |
|   | 47       | 686                                     |        |
|   | 683      | 902                                     |        |
|   | 456      | 443                                     |        |
|   |          | *************************************** |        |
| Planters                                | 126      | 144                                     |        |
| *************************************** | 458      | 285                                     |        |
|   | 464      | 200                                     |        |
|   | 362      | 499                                     |        |
|   | 660      | 244                                     |        |
|   | 379      | 698                                     |        |
|   | 574      | 671                                     |        |
|   |          | 90                                      |        |
|   |          | 323                                     |        |
| Green Roof                              |          | 2,150                                   |        |
|   |          | 3,240                                   | ~~~~~~ |
| Teaching Garden                         |          | 1,336                                   |        |
| TOTAL                                   | 15954 s  | of 20,779                               | sf     |

Pervious Area Required (Per C-1609) 30% x 66,150 = 19,845 sf



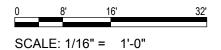


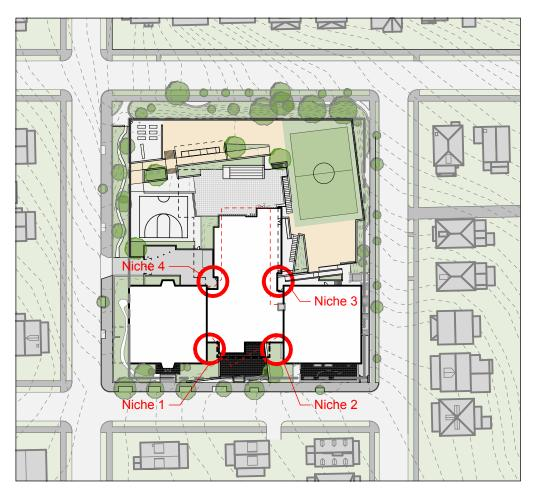
Penthouse - to be Demolished

SCALE: 1/16" = 1'-0"

Penthouse - Proposed

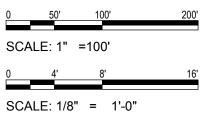
SCALE: 1/16" = 1'-0"

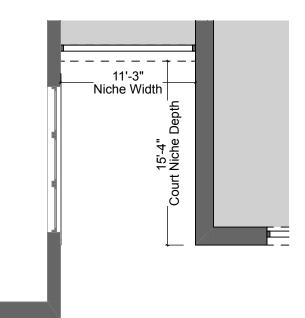


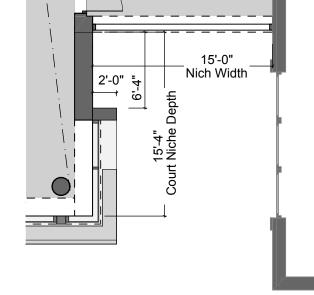


### **Court Niche Conditions**

SCALE: 1" =100'



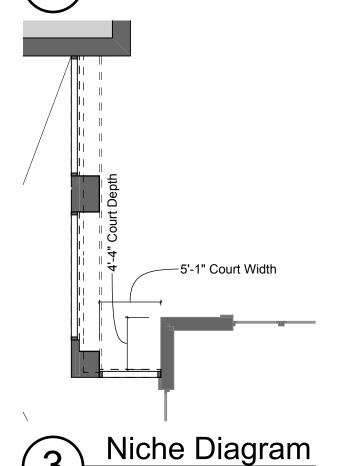


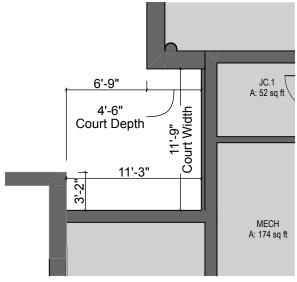


Niche Diagram

SCALE: 1/8" = 1'-0"







BZA.22