
824 13TH STREET NE

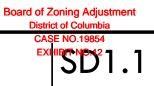
WASHINGTON DC 20002

SHEET INDEX - PT ARCHITECTURAL				
SHEET #	SHEET NAME			
SD1.1	COVER			
SD1.2	ZONING MAP			
SD1.3	ZONING ANALYSIS & UNIT COUNT			
SD3.1	SITE PLAN			
SD3.2	CELLAR FLOOR PLAN			
SD3.3	1ST FLOOR PLAN			
SD3.4	2ND FLOOR PLAN			
SD3.5	3rd floor plan			
SD3.6	ROOF PLAN			
SD4.1	ELEVATIONS			
SD4.2	ELEVATIONS			
SD4.3	ELEVATIONS			
SD91	ZONING ANALYSIS			



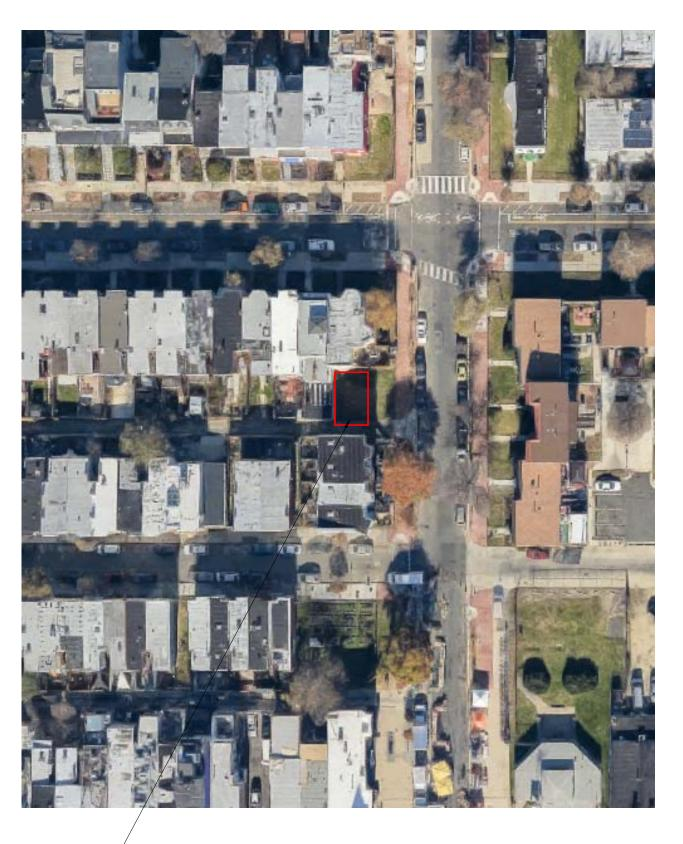


BZA APPLICATION - DRAWING SET 07.30.2018 COVER



SITE









ZONING MAP

SD1.2

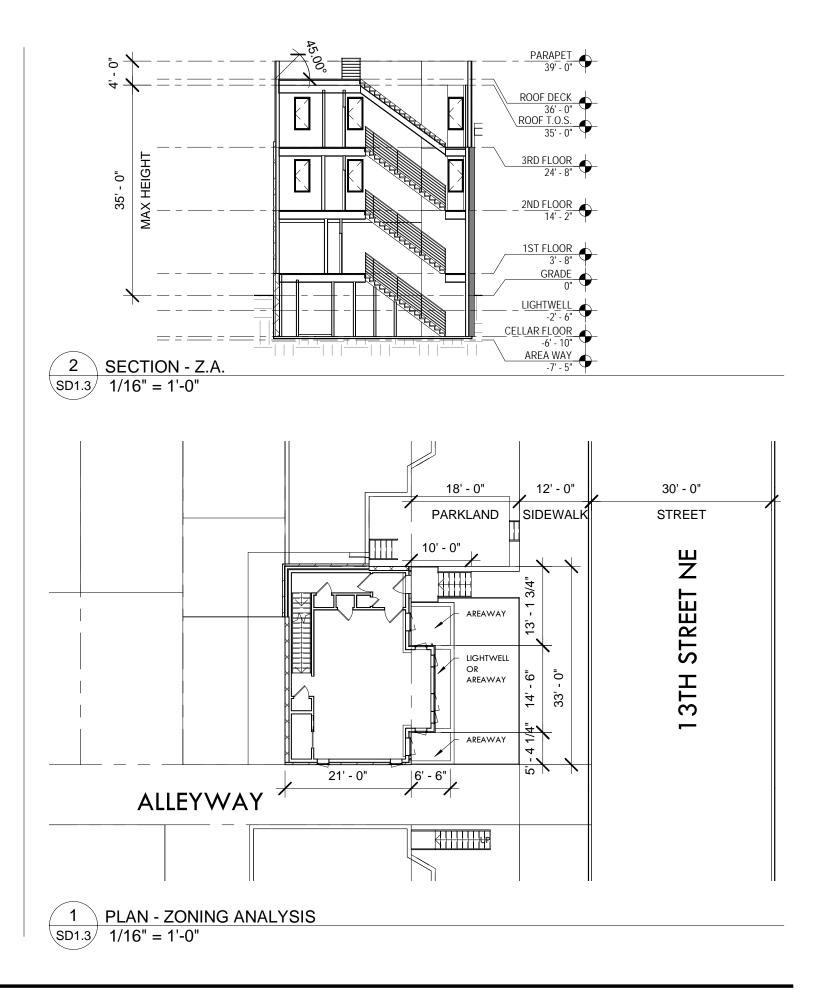
ZONING ANALYSIS

PROJECT ADDRESS:		SS: 824 13TH ST NE WASHINGTON DC 20002				DOR	GROSS FLOOR AREA
	HISTORIC:	NOT	T APPLICABLE		FIR	LLAR: ST: COND:	693 GSF 693 GSF 693 GSF
	SQUARE	LOT	ZONE	LOT SIZE		RD:	693 GSF
	1003	0145	RF-1	693 SF	то	TAL:	2,772 GSF

	ALLOWABLE (RF-1)	EXISTING	PROPOSED
LOT SIZE	1,800 SF	0 SF	693 SF
LOT OCCUPANCY	60% (1,080 SF)	0%	100%
FAR	N/A	N/A	N/A
PENTHOUSE FAR	N/A	N/A	N/A
REAR YARD SETBACK	20'-0" MIN	0'-0"	0'-0"
BUILDING HEIGHT	35'-0"	N/A	35'-0"
PENTHOUSE HEIGHT	10'-0"	N/A	N/A
OPEN COURT	N/A	N/A	N/A
CLOSED COURT	N/A	N/A	N/A
RESIDENTIAL PARKING	1 SPACE / 2 DWELLING UNITS	1 SPACE / 2 DWELLING UNITS	0
LONG TERM BICYCLE PARKING	N/A	N/A	N/A
SHORT TERM BICYCLE PARKING	N/A	N/A	N/A
GAR	N/A	N/A	N/A
IZ	N/A	N/A	N/A

DC PUBLIC REALM - PROJECTIONS

	ALLOWABLE	EXISTING	PROPOSED
MINIMUM CLEAR SPACE FROM ALL PROJECTIONS TO FACE OF CURB	10'-0"	0'-0"	10'-0" MIN
AREAWAY PROJECTION	4'-0"	0'-0"	4'-0"
1 BAY WINDOW PROJECTION WIDTH	13'-0" FOR 24'-0" IN BUILDING WIDTH, 2" ADDITIONAL FOR EVERY ADDITIONAL FOOT OF BUILDING WIDTH	0'-0"	14'-6"
2 BAY WINDOW PROJECTION WIDTH	13'-0" FOR 24'-0" IN BUILDING WIDTH, 6" ADDITIONAL FOR EVERY ADDITIONAL FOOT OF BUILDING WIDTH	0'-0"	17'-6"
DEPTH OF BAY WINDOW PROJECTION	4'-0" ON A STREET MORE THAN 70'-0" WIDE	0'-0"	4'-0"
STEP PROJECTIONS	10' ON ALL PARKED STREETS	0'-0"	10'-0"





BZA APPLICATION - DRAWING SET 07.30.2018

ZONING ANALYSIS & UNIT COUNT













824 13th Street NE Washington, DC 20002 BZA APPLICATION - DRAWING SET 07.30.2018 EXISTING PHOTOGRAPHS





SD1.6

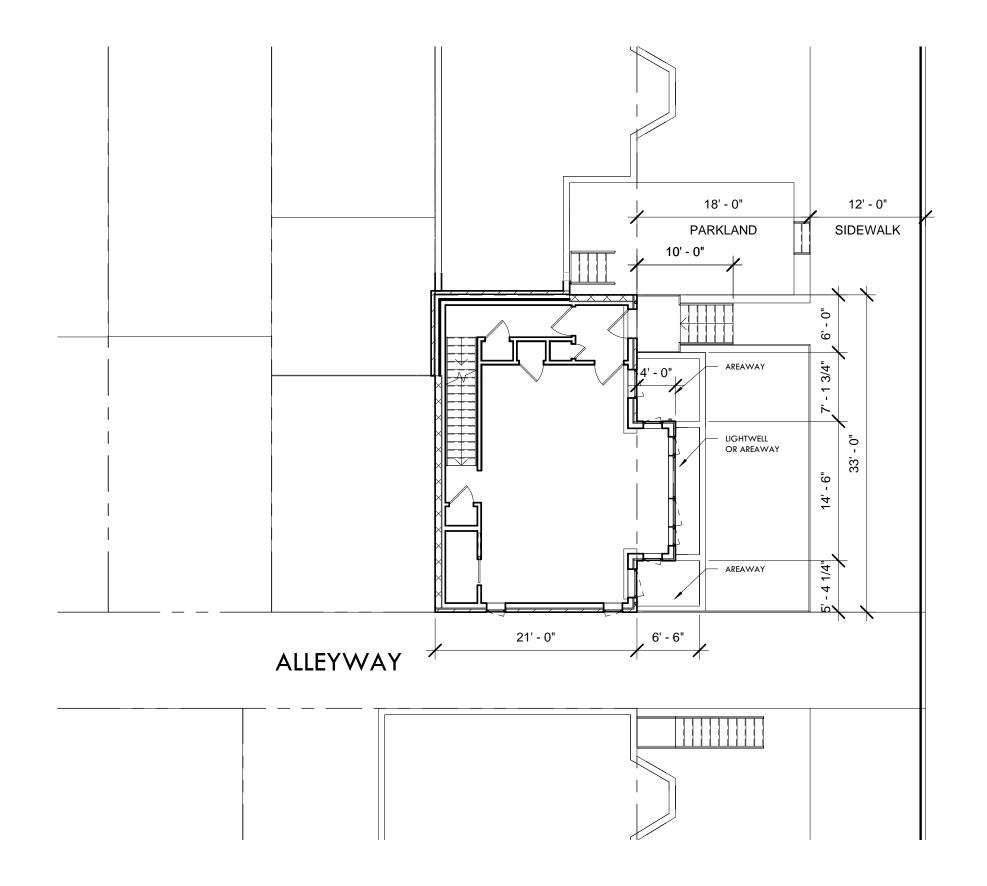


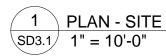




PERSPECTIVE VIEWS

SD2.2

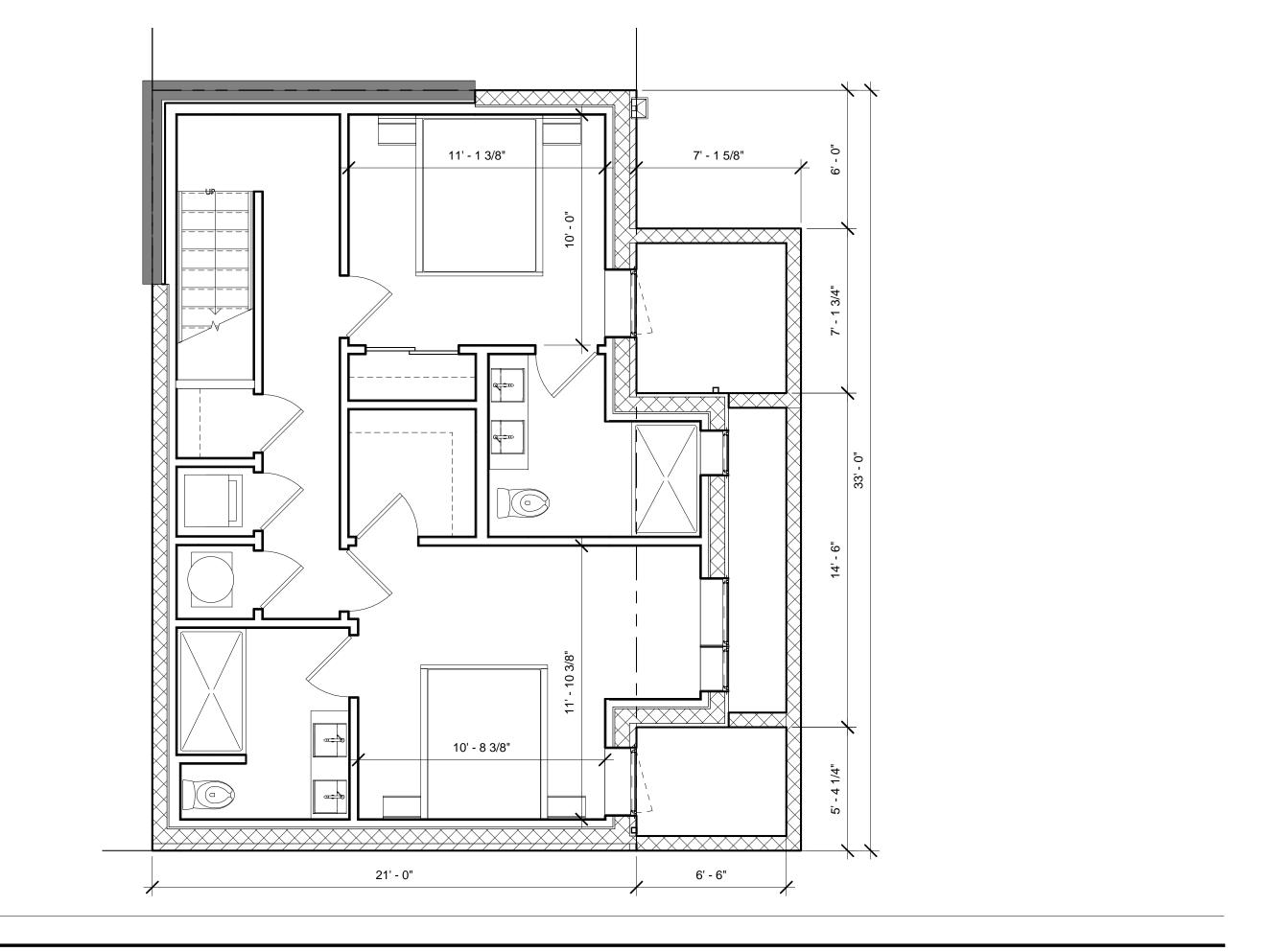






SITE PLAN

1 3TH STREET NE



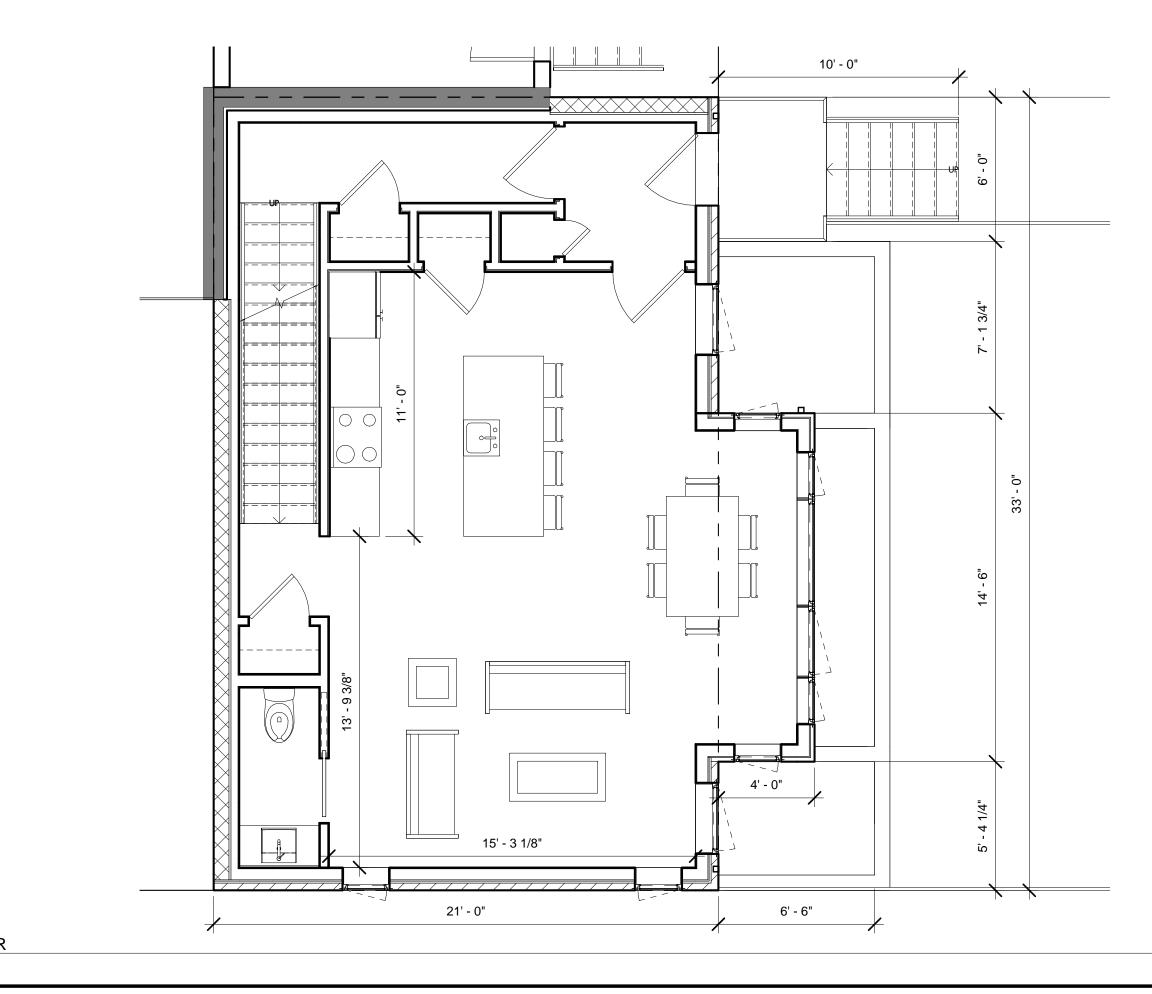
1 PLAN - CELLAR SD3.2 1/4" = 1'-0"



BZA APPLICATION - DRAWING SET 07.30.2018

CELLAR FLOOR PLAN

SD3.2

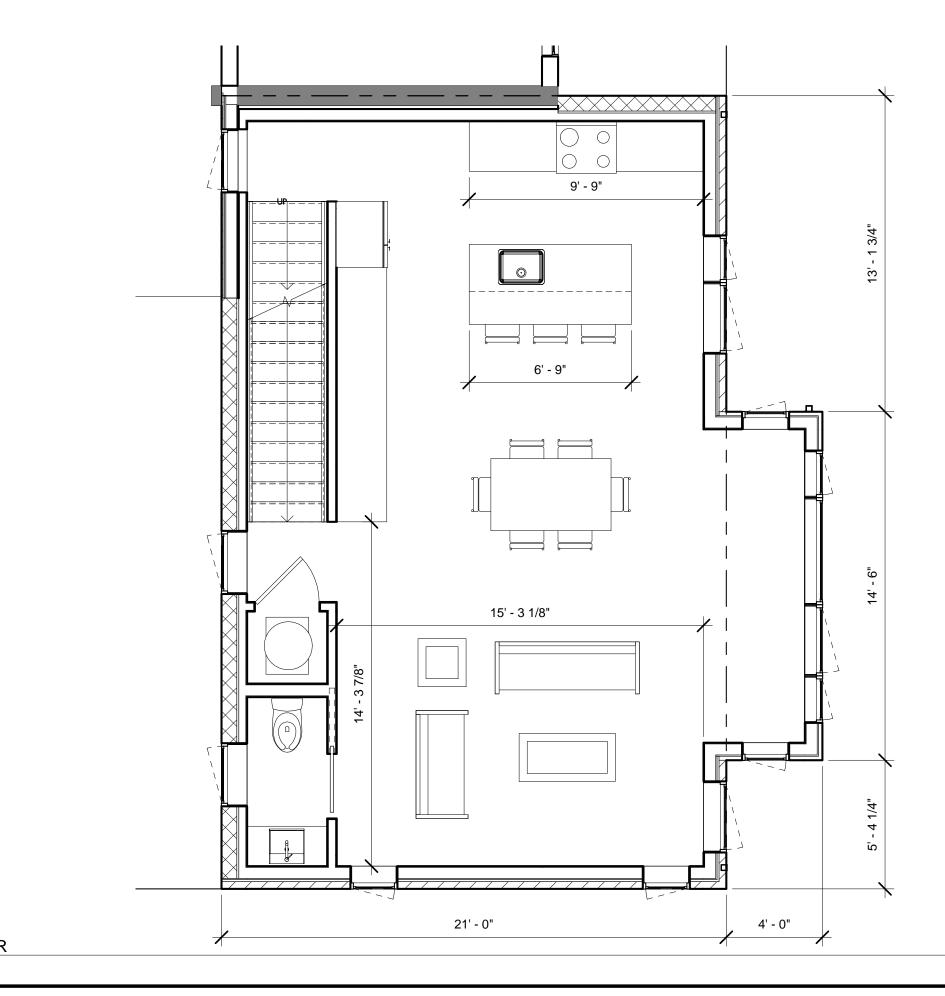


1 PLAN - 1ST FLOOR SD3.3 1/4" = 1'-0"



BZA APPLICATION - DRAWING SET 07.30.2018

1ST FLOOR PLAN



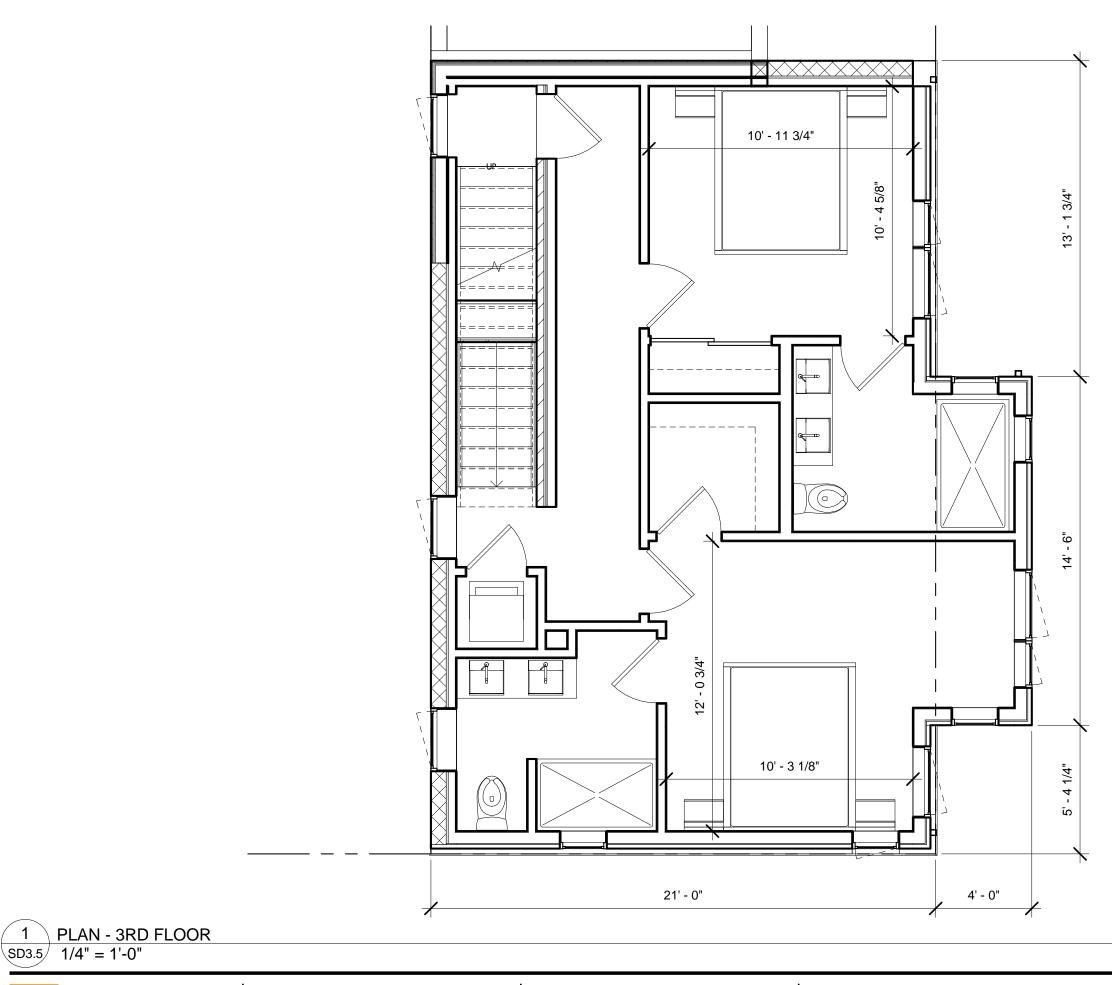
1 PLAN - 2ND FLOOR SD3.4 1/4" = 1'-0"



BZA APPLICATION - DRAWING SET 07.30.2018

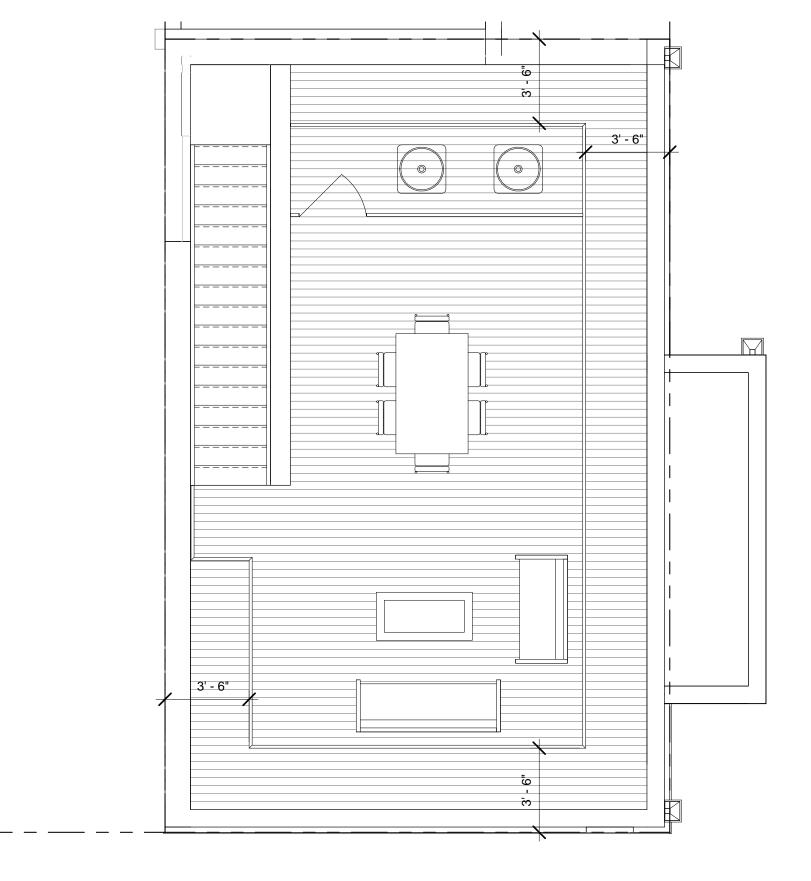
2ND FLOOR PLAN

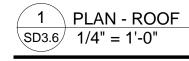
SD3.4





3RD FLOOR PLAN







ROOF PLAN

SD3.6



ELEVATION - EAST 1 3/16" = 1'-0"



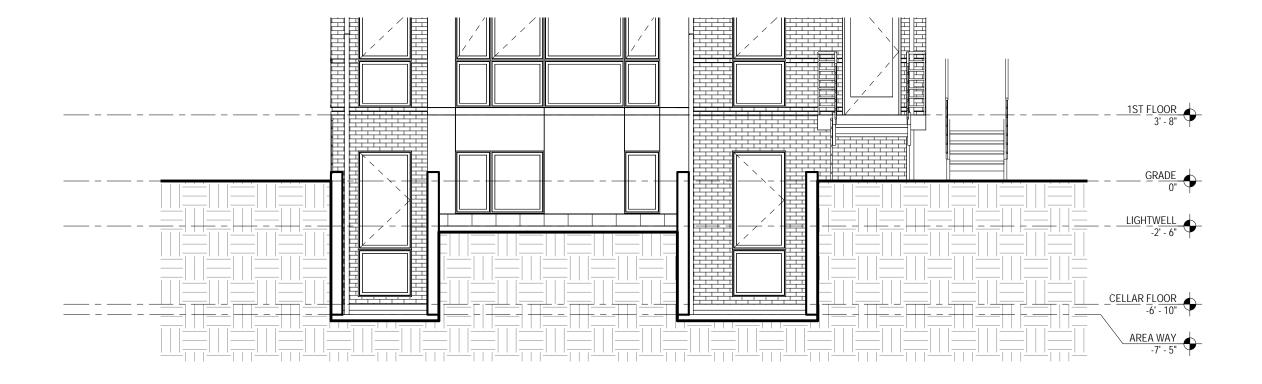
134

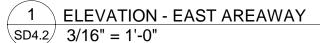
824 13th Street NE SQUARE 134 ARCHITECTS 1501 11th Street NW, Suite 3, Washington DC 20001 202, 328, 0134 Washington, DC 20002

BZA APPLICATION - DRAWING SET 07.30.2018

ELEVATIONS

SD4.1

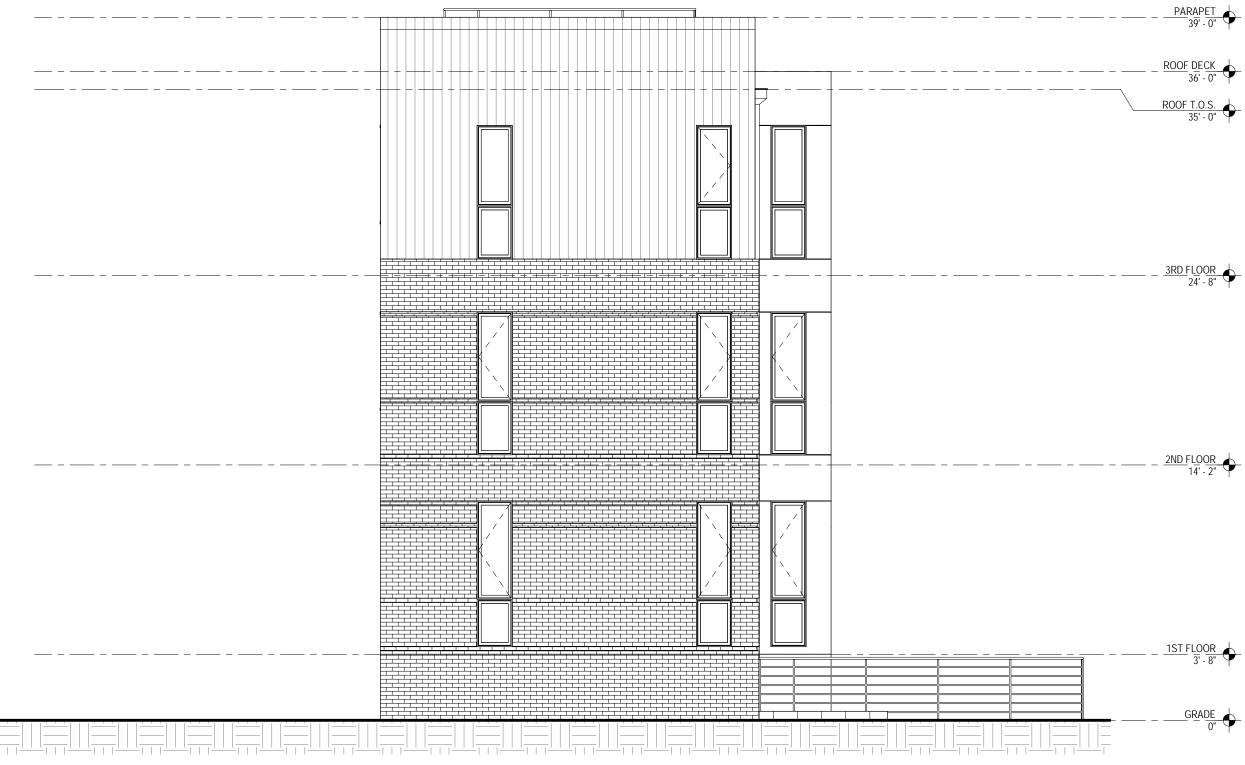


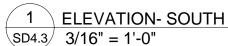




ELEVATIONS

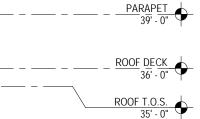
SD4.2







ELEVATIONS





SD4.3