

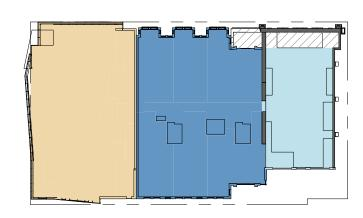
CHURCH: LEVEL 01, RES: LEVEL 01

AREA LOCATIONS	SITE AREA	LEVEL GSF	LOT OCCUPANCY
CHURCH	15,612 SF	5,020 SF	32.2%
RESIDENTIAL - ADDITION	15,612 SF	5,519 SF	35.4%
RESIDENTIAL - PARISH HALL	15,612 SF	3,003 SF	19.2%
TOTAL:		13,542 SF	86.7%



CHURCH: LEVEL 01, RES: LEVEL 02

AREA LOCATIONS	SITE AREA	LEVEL GSF	LOT OCCUPANCY
CHURCH	15,612 SF	5,020 SF	32.2%
RESIDENTIAL - ADDITION	15,612 SF	5,532 SF	35.4%
RESIDENTIAL - PARISH HALL	15,612 SF	2,719 SF	17.4%
TOTAL:		13,270 SF	85.0%



CHURCH: LEVEL 02, RES: LEVEL 03

AREA LOCATIONS	SITE AREA	LEVEL GSF	LOT OCCUPANCY
CHURCH	15,612 SF	5,020 SF	32.2%
RESIDENTIAL - ADDITION	15,612 SF	5,527 SF	35.4%
RESIDENTIAL - PARISH HALL	15,612 SF	2,373 SF	15.2%
TOTAL:		12,920 SF	82.8%



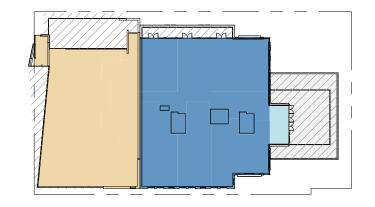
CHURCH: LEVEL 02 MEZ., RES: LEVEL 04

AREA LOCATIONS	SITE AREA	LEVEL GSF	LOT OCCUPANCY
CHURCH	15,612 SF	5,020 SF	32.2%
RESIDENTIAL - ADDITION	15,612 SF	5,528 SF	35.4%
RESIDENTIAL - PARISH HALL	15,612 SF	2,090 SF	13.4%
TOTAL:		12,638 SF	80.9%



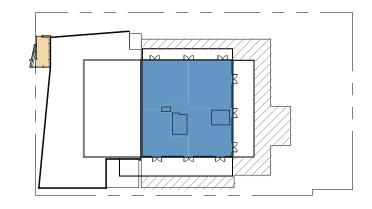
CHURCH: LEVEL 03, RES: LEVEL 05

AREA LOCATIONS	SITE AREA	LEVEL GSF	LOT OCCUPANCY
CHURCH	15,612 SF	5,020 SF	32.2%
RESIDENTIAL - ADDITION	15,612 SF	5,388 SF	34.5%
RESIDENTIAL - PARISH HALL	15,612 SF	1,709 SF	10.9%
TOTAL:		12,116 SF	77.6%



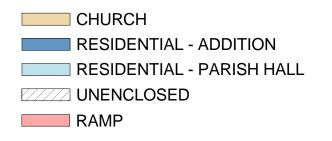
CHURCH: LEVEL 04, RES: LEVEL 06

AREA LOCATIONS	SITE AREA	LEVEL GSF	LOT OCCUPANCY
CHURCH	15,612 SF	3,796 SF	24.3%
RESIDENTIAL - ADDITION	15,612 SF	5,183 SF	33.2%
RESIDENTIAL - PARISH HALL	15,612 SF	209 SF	1.3%
TOTAL:		9,188 SF	58.9%



CHURCH: ROOF, RES: LEVEL 07

AREA LOCATIONS	SITE AREA	LEVEL GSF	LOT OCCUPANCY
	15,612 SF	5,317 SF	34.1%
CHURCH	15,612 SF	129 SF	0.8%
RESIDENTIAL - ADDITION	15,612 SF	2,407 SF	15.4%
TOTAL:		7,853 SF	50.3%



TOTAL LOT OCCUPANCY:	O	IAL	LOT	OCCUPANCY:	

STANDALONE AREAS AS PERCENTAGE OF **TOTAL LOT OCCUPANCY:**

RETAINED PARISH HALL: 19.2% - 3,003 SF CHURCH SANCTUARY FLOOR: 32.2% - 5,020 SF RESIDENTIAL LOBBY AND SERVICES: 18.9% - 2,962 SF GARAGE ACCESS RAMP: 6.1% - 952 SF

CHURCH - T.O. TOWER CHURCH - PENTHOUSE CHURCH - ROOF RESIDENTIAL - ROOF **RESIDENTIAL - LEVEL 07** CHURCH - LEVEL 04 RESIDENTIAL - LEVEL 06 CHURCH - LEVEL 03 RESIDENTIAL - LEVEL 05 CHURCH - LEVEL 02 RESIDENTIAL - LEVEL 04 MEZZANINE **RESIDENTIAL - LEVEL 03** CHURCH - LEVEL 02 RESIDENTIAL - LEVEL 02 **RESIDENTIAL - LEVEL 01** CHURCH - LEVEL 01

86.7%

LOT OCCUPANCY FLOOR-BY-FLOOR **Project Phase** BZÁ SUBMISSION Scale As indicated Date 2015-08-28

